

.



The former stationmaster's residence, Ladysmith. PF 1999 photograph

WAGGA WAGGA CITY COUNCIL Rural Heritage Study Volume 2 : Inventory Part 2

EUNONYHAREENYHA FOREST HILL GALORE GANMAIN GREGADOO GUMLY GUMLY HUMULA KAPOOKA KYEAMBA LADYSMITH LAKE ALBERT LOCKHART

PETER FREEMAN PTY LTD Conservation Architects / Planners • Canberra

FINAL DRAFT FEBRUARY 2000 Wagge

2000

WAGGA WAGGA CITY COUNCIL Heritage Study Volume 2 : Inventory Part 2

THE HERITAGE STUDY INVENTORY

THE INVENTORY STRUCTURE

Inventory data sheets have been prepared for those buildings, sites or landscape elements of significance which have been identified within the City of Wagga. In order to present this volume of information in a coherent manner the inventory has been ordered into localities, which correspond with the postal addressing system which is to be implemented by the Wagga Wagga City Council.

These localities are as follows, and their boundaries are outlined on the map below:



Map of the Wagga Wagga City Council area, showing localities. **Source:** WWCC

> RIVERINA REGIONAL LIBRARY

ARRANGEMENT OF THE INVENTORY ITEMS

The inventory has been placed within three volumes [Volumes 2 to 4], as follows.

Volume 2 Part 1

0

{

Alfredtown	ALF
Ashmont	ASH
Belfraydon	BEL
Big Springs	BIG
Bomen	BOM
Book Book	BOO
Borambola	BOR
Brucedale	BRU
Bulgary	BUL
Burrandana	BUR
Cartwright's Hill	CAR
Charles Sturt Uni	CHA
Collingullie	COL
Currawarna	CUR
Downside	DOW
Euberta	EUB

Volume 2 Part 2 [this volume]

Eunonyhareenyha	EUN
Forest Hill	FOR
Galore	GAL
Ganmain	GAN
Gregadoo	GRE
Gumly Gumly	GUM
Humula	HUM
Kapooka	KAP
Kyeamba	KYE
Ladysmith	LAD
Lake Albert	LAK
Lockhart	LOC

Volume 2 Part 3

Mangoplah	MAN
Matong	MAT
Maxwell	MAX
Moorong	MOO
Oberne Čreek	OBE
Oura	OUR
Pulletop	PUL
Rowan	ROW

Volume 2 Part 4

Tarcutta	TAR
The Gap	TGA
The Rock	TRO
Uranquinty	URA
Yarragundry	YAR

CUR 02 CUR 03	Currawarna Community Centre Currawarna Cemetery	Currawa rn a Currawarna
DOW 01		Downside
DOW 01 DOW 02	Downside hall and recreation ground	Downside
DOW 02 DOW 03	St Stephen's Uniting Church	Downside
	Downside shooting range	
EST 01	Estella house, outbuildings and stables	Wagga Wagga
EUB 01	Timber and slab building on Riverslie	Euberta
EUB 02	Euberta community centre [former school]	Euberta
EUB 03	Euberta hall, tennis courts and recreation reserve	Euberta
EUB 04	Rathmount	Malebo
EUB 05	Windy Hill pise house	Malebo
EUB 06	Malebo park pise house, well and sawmill [RNE?]	Malebo
EUB 07	Malebo School [former]	Malebo
EUN 01	Hareenyha East woolshed and shearers' quarters	Eunonyhareenyh
EUN 02	Hareenyha slab shed	Eunonyhareenyh
EUN 03	Eunonyhareenyha cottage and 1920 cottage	Eunonyhareenyh
FOR 01	Cowell and Saxon family graves	Forest Hill
FOR 02	Timber railway bridge	Forest Hill
FOR 03	RAAF Base gatehouse	Forest Hill
GAL 01	Arajoel Siding grain silos	Arajoel
GAL 02	Hill Plain blacksmith's shop	Galore
GAL 03	Wagingoberembee graves	Galore
GAL 04	Wagingoberembee log shed	Galore
GAL 05	Church of St Michael's and Angels	Galore
GAL 06	Galore Siding	Galore
GAL 07	Roman Catholic Church	Galore
GAL 08	Galore Hall and tennis courts	Galore
GAL 09	Arajoel Homestead complex	Galore
GAN 01	Ganmurra bridge Glen Eith Park stables	Ganmurra
GAN 02	Kockibitoo School [former]	Kockibitoo
GAN 03		Kockibitoo
GAN 04	Mangain Reserve shooting range	Mangain
GRE 01	Gregadoo Station complex	Gregadoo
GRE 02	Stone ruin	Gregadoo
GRE 02	Ivy Dale	Gregadoo
GRE 02	Ivy Dale woolshed	Gregadoo
GUM 01	Gumly Gumly homestead	Gumly Gumly
GUM 02	St Ninian's Church	Gumly Gumly
HUM 01	Federation timber residence	Humula
HUM 02	Humula recreation ground and meeting room	Humula
HUM 03	Humula recreation ground entrance gates	Humula
HUM 04	Chinaman's Hill	Humula
HUM 05	Carabost Creek Chinese mine sites	Humula
HUM 06	Cottage	Humula
HUM 07	Humula Hotel ruin	Humula
HUM 08	Tin Shed Hotel ruin	Humula
HUM 09	Railway bridge	Humula
HUM 10	Humula Station	Humula
HUM 11	Humula Station woolshed and fittings	Humula
HUM 12	Former boxing ring	Humula
HUM 13	CWA Rooms [former]	Humula
	Humula Hall	Humula
HUM 14		
HUM 14 HUM 15	Humula post office	Humula
HUM 15	Humula post office	Humula
HUM 15 HUM 16	Humula post office St Therese Roman Catholic Church Union Church	Humula Humula
HUM 15 HUM 16 HUM 17	Humula post office St Therese Roman Catholic Church	Humula Humula Humula
HUM 15 HUM 16 HUM 17 HUM 18 HUM 19	Humula post office St Therese Roman Catholic Church Union Church Humula Cemetery Possum Plain woolshed	Humula Humula Humula Humula Humula
HUM 15 HUM 16 HUM 17 HUM 18 HUM 19 HUM 20	Humula post office St Therese Roman Catholic Church Union Church Humula Cemetery Possum Plain woolshed Humula Galvin Tennis Club	Humula Humula Humula Humula Humula Humula
HUM 15 HUM 16 HUM 17 HUM 18 HUM 19 HUM 20 HUM 21	Humula post office St Therese Roman Catholic Church Union Church Humula Cemetery Possum Plain woolshed Humula Galvin Tennis Club Humula Public School	Humula Humula Humula Humula Humula Humula Humula
HUM 15 HUM 16 HUM 17 HUM 18 HUM 19 HUM 20 HUM 21 HUM 22	Humula post office St Therese Roman Catholic Church Union Church Humula Cemetery Possum Plain woolshed Humula Galvin Tennis Club Humula Public School Cheney graves	Humula Humula Humula Humula Humula Humula Humula Humula
HUM 15 HUM 16 HUM 17 HUM 18 HUM 19 HUM 20 HUM 21 HUM 22 HUM 23	Humula post office St Therese Roman Catholic Church Union Church Humula Cemetery Possum Plain woolshed Humula Galvin Tennis Club Humula Public School Cheney graves Shockeroo Homestead	Humula Humula Humula Humula Humula Humula Humula Humula Humula
HUM 15 HUM 16 HUM 17 HUM 18 HUM 19 HUM 20 HUM 21 HUM 22 HUM 23 HUM 23 HUM 24	Humula post office St Therese Roman Catholic Church Union Church Humula Cemetery Possum Plain woolshed Humula Galvin Tennis Club Humula Public School Cheney graves Shockeroo Homestead Federation timber cottage	Humula Humula Humula Humula Humula Humula Humula Humula Humula Humula
HUM 15 HUM 16 HUM 17 HUM 18 HUM 19 HUM 20 HUM 21 HUM 22 HUM 23	Humula post office St Therese Roman Catholic Church Union Church Humula Cemetery Possum Plain woolshed Humula Galvin Tennis Club Humula Public School Cheney graves Shockeroo Homestead	Humula Humula Humula Humula Humula Humula Humula Humula Humula

]

 $\left[\right]$

 \int

IJ

]

]

 $\left[\right]$

-

OBE 11	St Albans Lucas Memorial Church	Westbrook
OBE 12	Westbrook Public School site	Westbrook
OBE 13	Westbrook PMG building	Westbrook
OUR 01	Numeralla Park	Oura
OUR 02	Oura community centre and tennis courts	Oura
OUR 03	Oura Station homestead	Oura
OUR 04	Scots Church	Oura
OUR 05	Brick cottage	Oura
OUR 06	Pise cottage	Oura
PUL 01	Mud brick ruin	Pulletop
PUL 02	Pulletop Siding	Pulletop
PUL 03	Pulletop Station homestead ruin	Pulletop
PUL 04	Pulletop Station manager's cottage [former chapel]	Pulletop
PUL 05	Cressy Park	Pulletop
PUL 06	Knox Union Church	Pulletop
PUL 07	Wandoo stone cottage	Westby
PUL 08	Railway cutting	Westby
PUL 09	Westby railway station and turntable site	Westby
PUL 10	Westby school site and pise cottage	Westby
PUL 11	Wingelo yards	Westby
PUL 12	Stone ruin	Westby
ROW 01	Rowan	Wagga Wagga
TAR 01	Tennis courts	Keajura
TAR 02	St Columba's Presbyterian Church	Tarcutta
TAR 03	Inflammable liquid store	Tarcutta
TAR 04	Tarcutta Public School	Tarcutta
TAR 05	Cynthia Street corrugated iron cottage	Tarcutta
TAR 06 TAR 07	Cynthia Street slab cottage	Tarcutta
TAR 08	Cynthia Street slab and timber shed St Mark's Mate Memorial Church	Tarcutta Tarcutta
TAR 00	St Mark's Mate Memorial Church graves	Tarcutta
TAR 10		Tarcutta
TAR 10	Tarcutta Cemetery Tarcutta school and residence [former]	Tarcutta
TAR 12 D		Tarcutta
TAR 13	Hambledon outbuildings	Tarcutta
TAR 14	Tarcutta Inn [former]	Tarcutta
TAR 15	Tarcutta Railway Station complex	Tarcutta
TAR 16	Tarcutta Railway Station complex and former shop	Tarcutta
TAR 17	Tarcutta House	Tarcutta
TAR 18	Elizabeth Nugent grave on 'College Creek'	Tarcutta
TAR 19	Toonga Homestead	Tarcutta
TAR 20	Toonga shearers' quarters	Tarcutta
TAR 21	Wynyard woolshed	Tarcutta
TAR 22	Chinese clearing site	Tarcutta
TAR 23	Edwards Siding, bridge and abandoned railway line	Tarcutta
TAR 24	Split log fence	Tarcutta
TAR 25	Tennis courts, Breaden Sportsground	Tarcutta
TAR 26	Sydney Street corrugated iron shop [former]	Tarcutta
TAR 27	Sydney Street butcher shop	Tarcutta
TAR 28	CWA Hall	Tarcutta
TAR 29	Post office [former]	Tarcutta
TAR 30	Sydney Street house and forme store	Tarcutta
TAR 31	Police Station	Tarcutta
TAR 32	Sydney Street slab house St Francis Yourian Barran Catholia Church	Tarcutta
TAR 33	St Francis Xavier Roman Catholic Church	Tarcutta
TAR 34	Tarcutta Hotel	Tarcutta
TAR 35	Tarcutta Memorial Hall	Tarcutta
TAR 36	Tarcutta Store/Cafe	Tarcutta Tarcutta
TAR 37	Sydney Street timber store	Tarcutta
TAR 38	Truckies' memorial	Tarcutta
TAR 39 TAR 40	Sydney Street commercial building [fmr CBC bank]	Tarcutta Tarcutta
TAR 40 TAR 41	Brooklyn woolshed Umbango Siding	Tarcutta Umbango
TGA 01	Cottee recreation reserve	Umbango
	Conce recreation reserve	Cottee

1

 $\left[\right]$

J

Ĵ

]

Ú

 \prod

]

]

Í

]

Ĵ

]

]

]

-

Name: Hareenyha East woolshed & shearers' quarters Address: Pattersons Road			Reference No:	EUN 01	
Town/Place	Eunor	yhareenyha	Suburb/Locality	Eunonyhareenyha	
Other Names			Curr	rent Heritage Listings	
Related Place	s				
Thematic Con	ıtext	Pastoralism			
Site Type		Woolshed			
Property Deta	ils				
Map Reference	ce	Wagga Wagga 8327-1-N 424 206			
Historical Bac	karound				

Historical Background

Robert Dunn settled behind Oura in 1865 on property called 'Fairfield'. In 1890 he built and moved onto 'Kurrajong' on Pattersons Road, Oura. Hareenyha Woolshed, originally on 'Yamba', was moved to its present location in 1889, and was the outstation and woolshed for Eunonyhareenyha Station until its subdivision in 1910. Hareenyha became the property of the Dunns of 'Kurrajong' Station, which comprised 16,000-20,000 acres. Bill Dunn simplified the name to 'Hareenyha' after WWII. Kurrajong was sold and renamed 'Wangala'.

Description

Constructed of cypress pine bush poles and sawn timber with remnant slab cladding as well as corrugated iron. An unusual feature to facilitate access to sheep was a 8" by 4" running board around the perimeter of the pens. There are remnant early yards attached, and original features such as a wool press *in situ*. Currently proposed for demolition. There are shearers quarters nearby, in fair to poor condition, comprising accommodation blocks clad with galvanised iron with a washroom and kitchen block [falling down].


Statement of Significance

An interesting example of a woolshed complex evidencing 19th century large-scale pastoralism, now becoming rare throughout the Wagga region. Local significance.

Photograph/Plan

Sources of Information

Marion Cook Anthony Dunn Mr. Jarvie McNickle



Name: Address:	Hareenyha slab shed Pattersons Road	Reference No:	EUN 02
Town/Place	own/Place Eunonyhareenyha		Eunonyhareenyha
Other Names		Curr	ent Heritage Listings
Related Places			
Thematic Conte	xt Pastoralism		
Site Type	Miscellaneous		
Property Detail	3		
Map Reference	Wagga Wagga 8327-1-N 423 203		
Historical Back Possibly a stab	-		

Description

]

A vertical slab shed with a corrugated iron clad gable roof and a loft. Appears to have been modified, perhaps by the removal of some external walls.

Statement of Significance

An interesting timber outbuilding, obviously dating from an earlier, large-scale pastoral use. Local significance.

Photograph/Plan



Sources of Information

. .

Prepared by Peter Freeman Pty Ltd, Conservation Architects & Planners, Canberra, in association with Ms Sherry Morris, Historian, Wagga Wagga.

Name:

 \int

 \Box

Eunonyhareenyha cottage and c1920 cottage

Address: Oura Road

Town/Place Wagga Wagga



Reference No: EUN 03

Suburb/Locality Eunonyhareenyha

Former Kitchen and maids quarters building previously joined by breezeway to adjacent main homestead built 1896, alterations undertaken by present owners John and Dianne Simpson.

Prepared by Peter Freeman Pty Ltd, Conservation Architects & Planners, Canberra, in association with Ms Sherry Morris, Historian, Wagga Wagga.

Name: Cowell and Saxon family graves


Address: Cowells Road

Town/Place Forest Hill

 $\left[\right]$

Π

 \prod



Reference No: FOR 01

Suburb/Locality Forest Hill

Second headstone and recent tablet listing names of burials in his cemetery.

Name:	Timber railway bridge	Reference No:	FOR 03
Address:	O'Hehir's Road [near]		
Town/Place	Forest Hill	Suburb/Locality	Forest Hill
Other Names	Wagga Wagga-Tumbarumba Railway	, Curr	ent Heritage Listings
Related Places			
Thematic Cont	ext Transport		
Site Type	Railway		
Property Detai	ls		
Map Reference	e Lake Albert 8327-1-S 440 091		
Historical Back	cground		
In 1884 the ide	ea of a railway line connecting Wagga Wagga wit	h Tumbarumba was first 1	nooted. Railway planners

were sceptical as to its profitability as carriage by bullock dray was cheaper than by rail. Interest in the proposed line was revived in 1910. The line was opened for traffic as far as Humula on 14 May 1917. With a break for the war and after three years of construction the line to Tumbarumba was completed by May 1921. Passenger and freight traffic was discontinued during 1974. The line closed in 1987.

Description

A timber trestle railway bridge, lining to railway embankments.

Statement of Significance

An interesting example of railway technology during the early part of the twentieth century. Local significance.

Photograph/Plan

Sources of Information

Warwick Bradley, A History of Humula, its School and the District, Humula Centenary Committee, 1979 Brian Carroll Michael Lynch, The Coming of the Tumbarumba Railway', in Wagga Wagga & District Historical Society Journal, No. 6 1984

Prepared by Peter Freeman Pty Ltd, Conservation Architects & Planners, Canberra, in association with Ms Sherry Morris, Historian, Wagga Wagga.

Wagga	Wagga	Heritage	Study	1999
-------	-------	----------	-------	------

Name: Arajoel		biding grain silos	Reference No:	GAL 01
Address:				
Town/Place	Arajoel		Suburb/Locality	Galore
Other Names			Curre	nt Heritage Listings
Related Places	6			
Thematic Cont	text	Agriculture		
Site Type		Silos		
Property Detai	ils			
Map Referenc	e	Lockhart 8227-N 894 228		
Historical Bacl	kground			
The building service operat silo at Peak H	of the line ted until th ill. In 1916	od for the railway line from Uranquinty to followed years of agitation on the part of e 1960s. Bulk handling of wheat in NSW b the Government passed the Grain Elevato vas considered that bulk handling of the gr	the Associated Railway egan in 1918 with the oj r Act which provided fo	League. A weekly pening of the first public or the erection of many of

Description

than the handling of bagged wheat.


A concrete silo complex, probably constructed c1930s.

Statement of Significance

These concrete silos, which are commonly found dotted along railway lines, are the first structures associated with large-scale grain handling in the region and have a landmark quality. Local significance.

Photograph/Plan

[]



6 6		goberembee graves l Island Road	Reference No:	GAL 03
Town/Place	Galore		Suburb/Locality	Galore
Other Names			Curre	nt Heritage Listings
Related Places	s			
Thematic Con	text	Death		
Site Type		Cemetery		
Property Deta	ils			
Map Referenc	e	Berembed Weir 8228-S 899 363		
Historical Bac	kground			


Description

Celtic cross on a stepped plinth, the whole set on a raised platform with low cast iron fence with gates at either end. The fence shows evidence of earlier silver paint. The memorial commemorates Florence Leslie Rudd [died 9 August 1879 age 12 days], Ruby Rudd [died 4 March 1887 age 25], Arthur H.B. Rudd [5 July 1894 age 19], James V.I. Rudd [18 September 1934 age 70] and James Joseph Rudd [7 July 1893 age 58].

Statement of Significance

Historical and social significance as a fine example of a small burial site for a prominent family. Local significance.

Photograph/Plan



Name: Address:	Church Galore S	of St Michael and All Angels Street	Reference No:	GAL 05	
Town/Place	Galore		Suburb/Locality	ality Galore	
Other Names			Curre	ent Heritage Listings	
Related Places					
Thematic Cont	text	Religion			
Site Type		Church			
Property Detai	ls				
Map Reference	e	Lockhart. 8227-N 825 267 [approx.]			
Historical Back	kground				
Church of Eng	gland, buil	t in 1953. Services now held approximately even	ry five weeks.		

Description

 $\left[\right]$

]

 \prod

 $\left[\right]$

 $\left[\right]$

Π

Red brick church with parapetted gable ends to main building and porches.

Statement of Significance

The Church of St Michael and All Angels is of social significance to the local Anglican community. Local significance.

Photograph/Plan



Name: Address:		Catholic Church h Street [Sturt Highway]	Reference No:	GAL 07
Town/Place	Galore		Suburb/Locality	Galore
Other Names			Curre	nt Heritage Listings
Related Places				
Thematic Conte	ext	Religion		
Site Type		Church		
Property Detail	S	х. Х		
Map Reference		Lockhart. 8227-N 823 268 [approx.]		
Historical Back	ground			

Description This church features a later red brick addition to the front elevation of an earlier brick church building.

Statement of Significance The church is of social significance to the local Roman Catholic community. Local significance.

Photograph/Plan



Name: Galore Hall and tennis courts


Address: Mimosa Street

Town/Place Galore

Reference No: GAL 08

Suburb/Locality Galore

Galore tennis courts



Prepared by Peter Freeman Pty Ltd, Conservation Architects & Planners, Canberra, in association with Ms Sherry Morris, Historian, Wagga Wagga, and Dr Gary Richards, Planner, Canberra.

 $\left[\right]$

 \int

. .

Arajoel Homestead complex Name: GAL 09 **Reference No:** Address: Sturt Highway Town/Place Galore Suburb/Locality Galore Arajoel meathouse and bunkhouse Arajoel cookhouse

Name:		th Park stables			
Address:	Lower N	/liddle Road			
Town/Place	Kockibi	too	Suburb/Locality Ganmain		
Other Names			Curre	nt Heritage Listings	
Related Place:	5				
Thematic Con	text	Pastoralism			
Site Type		Stables			
Property Deta	ils				
Map Referenc	ze	Berembed Weir 8228-S 997 421			
Historical Bac	kground				
Built c1940s					

]

[

Timber stables of log and bush pole construction, overclad with corrugated galvanised iron. Straw and wire is used to insulate the roof.

Statement of Significance

Historical significance as an interesting example of farm building construction during the 1940s, insulated with straw. Local significance.

Photograph/Plan



Sources of Information Kevin Payne

Description

Name:		ibitoo School	Reference No: GAN 03			
Address:	Unna	med lane off Bartletts Road				
Town/Place	Kocki	ibitoo	Suburb/Locality Ganmain			
Other Names	i i		Curre	nt Heritage Listings		
Related Place	S					
Thematic Con	atext	Education				
Site Type		School				
Property Deta	ils					
Map Reference	ce	Berembed Weir 8228-S 958 396				

Historical Background

This former school building, which is in a dilapidate condition, has been converted to a woolshed/fodder store. The Kockibitoo tennis courts were formerly located on the corner of Bartletts Lane and Lower Middle Road [SW corner]. Probably built c1920s.

Description

Small timber building in poor condition with three 12-pane windows. The interior retains its fireplace and shelves and evidence of an earlier colour scheme [green and yellow with blue stripe]. Within the shelter to the northern side are the remains or evidence of rows of coat hooks. The style of the building is similar to other school buildings throughout the region, which generally have three windows to the south elevation and a skillion shelter with coat hooks to the north elevation.

Statement of Significance

Historic and social significance as a reminder of the small schools which once dotted the rural areas, and of the community focus the schools often had for the local residents. Local significance.

Photograph/Plan



Sources of Information Kevin Payne

Name: Mangai		in reserve shooting range	Reference No:	GAN 04	
Address:	Roping	Pole Road			
Town/Place	Manga	in	Suburb/Locality Ganmain		
Other Names			Curre	ent Heritage Listings	
Related Places	5				
Thematic Con	text	Sport			
Site Type		Shooting			
Property Detai	ils				
Map Reference		Coolamon 8328-S 015 366			
Historical Bac	kground				

Description


:

This former recreation reserve has been turned into a shooting range. There are two concrete bunkers with five radiating concrete strips numbered 1-25. There is also a remnant concrete cricket pitch. The hall was burnt down and replaced with a new hall however the red brick chimney remains as a feature of the hall forecourt.

Statement of Significance

The shooting range is of local and historic significance to the local community.

Photograph/Plan



Sources of Information

. .


Prepared by Peter Freeman Pty Ltd, Conservation Architects & Planners, Canberra, in association with Ms Sherry Morris, Historian, Wagga Wagga.

Name: Gregadoo Station complex

Address: Gregadoo Road

Town/Place Gregadoo

.



Reference No: GRE 01

Suburb/Locality Gregadoo

The grave of Emily Jane Cozens [18 October 1883 age 19]. The Nixon family burials have been exhumed and reinterred in the Wagga Wagga cemetery. This is the only gravestone and it is broken. Another burial is said to be that of a Chinese gardener.

The dip in the centre ground marks the site of the Chinese market gardener's cottage. The market garden was above this site and below the original homestead.




Prepared by Peter Freeman Pty Ltd, Conservation Architects & Planners, Canberra, in association with Ms Sherry Morris, Historian, Wagga Wagga, and Dr Gary Richards, Planner, Canberra.

Name:	5	le woolshed	Reference No:	GRE 04
Address:	Ivydale	e Road		
Town/Place	Gregad	00	Suburb/Locality	Gregadoo
Other Names			Curr	ent Heritage Listings
Related Place	5			
Thematic Con	text	Pastoralism		
Site Type		Woolshed		
Property Deta	ils			
Map Referenc	e	Lake Albert 8327-1-S 369 038		
Historical Bac	kground			

Description A sawn timber and bush pole framed woolshed with corrugated iron and slab exterior cladding.

Statement of Significance Historical and aesthetic significance for its interior detailing and remnant equipment.

Photograph/Plan



Sources of Information Jim Simpson

Name:		n theatre site	Reference No:	GUM 03
Address:	Sturt Hi	ghway, cnr Bakers Lane		
Town/Place	Gumly (Gumly	Suburb/Locality	Gumly Gumly
Other Names			Curre	nt Heritage Listings
Related Places				
Thematic Cont	text	Recreation		
Site Type		Drive-in theatre		
Property Detai	ls			
Map Reference		Lake Albert 8327-1-S 390 125		
Historical Background				

Description

A former drive-in theatre, now a weed-infested site with the projection room still extant.

Statement of Significance

The drive-in theatre site is of historical significance as a reminder of a form of recreation which was once popular but which has now all but disappeared. Local significance.

Photograph/Plan

Sources of Information



Prepared by Peter Freeman Pty Ltd, Conservation Architects & Planners, Canberra, in association with Ms Sherry Morris, Historian, Wagga Wagga.

Name: Address:	St Ninia Gumly I	an's Church Road	Reference No:	GUM 02
Town/Place Gumly (Suburb/Locality	
Other Names			Curre	ent Heritage Listings
Related Places	6			
Thematic Con	text	Religion		
Site Type		Church		
Property Detai	ils			
Map Referenc	e	Wagga Wagga 8327-1-N 398 134		

Historical Background

Built in 1942 free of debt to house the Sunday School then held on the Common under a large red gum tree. Mr Stephens of Gumly Gumly donated 1 acre for a non denominational Sunday School. Furniture was provided by the community. During late 1940s St Andrew's Presbyterian Church, Wagga Wagga, accepted financial and staffing responsibilities and began fortnightly church services in addition to weekly Sunday School. Used by Progress Association and Gumly Gumly Common Trust for meetings. Church services now conducted once a month.

Description

Fibro cement clad building with red painted corrugated iron roof. There are two 4-pane windows to either side with an extension to the rear of he building. Located on a corner site on the NE corner of the Gumly Gumly Homestead block.

Statement of Significance

Social significance to the local community of Gumly Gumly. Local significance.

Photograph/Plan



Sources of Information Daphne Maslin, Gumly Gumly the 1934 Settlement, 1983

Name: Address:		a Recreation Ground and Meeting Room as Street	Reference No: HUM 02 Suburb/Locality Humula		
Town/Place	Humul				
Other Names			Curre	nt Heritage Listings	
Related Place	s				
Thematic Con	ıtext	Sport			
Site Type		Recreation ground			
Property Deta	uls				
Map Reference		Oberne 8427-2-S 696 725			
Historical Background					

A previous small recreation reserve existed between the two creeks but this was spoilt by the construction of the railway line in 1922. John Cheney Jnr of Belmore, Possum Plain, gave this land to be used as racecourse, showground and public reserve. In 1929 a new nine hole golf course was built on the reserve and in 1933 a new golf clubhouse was built, extended in 1961. The meeting room was previously the tennis club pavilion, before the tennis courts were moved to their present location in the village. Now used as a venue for dances, cricket and pony club meetings. The refreshment pavilion is to the rear of this building.

Description

The entire Recreation Ground oval is encircled by a white pole barrier. The meeting room [pictured below] has vertical corrugated iron walls and roof, with timber serving counter and flaps, aluminium windows, with the west windows being louvred.

Statement of Significance

The Humula Recreation Reserve, meeting room and golf club are of historical and social significance to the community of Humula. Local significance.

Photograph/Plan



Sources of Information

Warwick Bradley, A History of Humula, its School and the District, Humula Centenary Committee, 1979 Moya Millard

Prepared by Peter Freeman Pty Ltd, Conservation Architects & Planners, Canberra, in association with Ms Sherry Morris, Historian, Wagga Wagga.

Name:	me: Humula Recreation Ground Entrance Gates		Reference No:	HUM 03
Address:	Douglas	Street		
Town/Place	Humula		Suburb/Locality	Humula
Other Names			Curre	nt Heritage Listings
Related Places				
Thematic Conte	ext	Events		
Site Type		Memorial		
Property Detail	S			
Map Reference Obe		Oberne 8427-2-S 695 725		
Historical Background				

Description

Π

Û

 $\left[\right]$

Concrete entrance arch, with wrought iron gates and a marble plaque which reads: The entrance arch was erected to the memory of the men of Humula and district who fell in the Great War [1914-1918].

Statement of Significance

The Humula Recreation Reserve memorial gates are of social significance to the community of Humula. Local significance.

Photograph/Plan



Name: Carabost Creek Chinese mine sites		st Creek Chinese mine sites	Reference No: HUM 05	05
Address:	Downf	all Road		
Town/Place	Humul	a	Suburb/Locality Humula	
Other Names		Abandoned alluvial gold mining complex	Current Heritage Listings	;
Related Place	s			
Thematic Con	ıtext	Mining		
Site Type		Ethnic influences		
Property Deta	ils			
Map Reference		Oberne 8427-2-S 682 713		
- •••• • • • • •				

Historical Background

In July 1851 gold was found in the Adelong Creek and in November 1851 F.E. Manning wrote to the Rev. W.B. Clarke saying that gold had been found in the Carabost/American Yards area. Carabost and Umbango Creeks were mined for alluvial gold, and according to local informants these particular mines and water races were established about 90 years ago by a community of Chinese, with levels decided by water in a glass bottle. They also established market gardens on the flats of both creeks. An 1896 report described the diggings as being in a parlous condition so it is likely that the main Chinese presence would have been well before then.

Description

There were two water races dug along the west side of Carabost Creek. On the north side of the lower gully are the remains of a hut site, built late 1930s or 1940s for an English itinerant worker, Scottie Ireland. Remnants of tailing mounds are located on the floor of the workings. A low stone wall is from a later period. Elsewhere along the banks of both creeks are occasional shallow shafts, remnants of a much larger expanse of workings long since obliterated through cultivation.

Statement of Significance

Historical significance as evidence of Chinese mining activity in the area. Local significance.

Photograph/Plan



Sources of Information

Warwick Bradley, A History of Humula, its School and the District, Humula Centenary Committee, 1979 Jim Evans NSW Department of Mines, Annual Report, Sydney, 1895 and 1896

Name:

Carabost Creek Chinese mine sites Downfall Road

Address: Humula

Town/Place



Reference No: HUM 05

Suburb/Locality Humula

The main alluvial workings, measuring about 60 m x 60 m at their widest extent, with a maximum face of about five metres. The upper race entered a dam on the north side of the workings, from whence a short race was constructed to the workings, from whence a short race was constructed to bring the water over the face for ground sluicing. It is likely that the lower race was constructed to bring water on site for processing the wash dirt. This would have avoided carting the wash down a very steep descent to the creek. Remnants of tailing mounds are located on the floor of the workings, however, they have been too disturbed to be of any use in determining whether they conform to the neat vertically stacked mounds characteristic of Chinese workings elsewhere workings elsewhere.

The low stone wall at the foot of the workings was constructed in relatively recent times, probably as part of a stock pen, and is not part of the workings.



Prepared by Peter Freeman Pty Ltd, Conservation Architects & Planners, Canberra, in association with Ms Sherry Morris, Historian, Wagga Wagga, and Dr Gary Richards, Planner, Canberra.

Name:	Humula	a Hotel ruin	Reference No: HUM 07		
Address:	Eight M	file Road			
Town/Place	Humula		Suburb/Locality	• Humula	
Other Names			Curre	ent Heritage Listings	
Related Places	S	Tin Shed Hotel			
Thematic Con	text	Commerce			
Site Type		Hotel			
Property Deta	ils				
Map Referenc	ce	Oberne 8427-2-S 685 725			
Historical Bac	kground:				
		d granted a Hotel licence. Comprised two bedroor			

which served also as a bar. Later an additional bathroom and six bedrooms were built. The talented musical family the Quinlans owned it, later Mr Alf Keen and then the Carmody family. The hotel was gutted by fire in December 1941 and the Carmody family escaped by breaking a bedroom window. Within a week an alternative bar was set up in a laundry to be followed by the conversion of the hotel garage, known as The Tin Shed.

Description

Stone ruin.

Statement of Significance

Historical and social significance to the local community of Humula. Local significance.

Photograph/Plan



Sources of Information

Warwick Bradley, A History of Humula, its School and the District, Humula Centenary Committee, 1979 Jim Evans Norm Harvey

Prepared by Peter Freeman Pty Ltd, Conservation Architects & Planners, Canberra, in association with Ms Sherry Morris, Historian, Wagga Wagga.

Name:	Railway Bridge	Reference No: HUM 09
Address:	Eight Mile Road [off]	
Town/Place	Humula	Suburb/Locality Humula
Other Names		Current Heritage Listings
Related Places	s Wagga to Tumbarumba Railway	' sites
Thematic Con	text	
Site Type		
Property Deta	ils	
Map Referenc	ce Oberne 8427-2-S 687 724	
Historical Bac	kground	
		ga with Tumbarumba was first mooted. Railway planners

rofitability as carriage by bullock dray was cheaper than by rail. Interest in the pro line was revived in 1910. The line was opened for traffic as far as Humula on 14 May 1917. With a break for the war and after three years of construction the line to Tumbarumba was completed by May 1921. Passenger and freight traffic was discontinued during 1974. The line closed in 1987.

Description

Wooden railway bridge over Carabost Creek, adjoining Humula Eight Mile Road.

Statement of Significance

An interesting example of railway technology during the first half of the 20th century. Local significance.

Photograph/Plan



Sources of Information

Warwick Bradley, A History of Humula, its School and the District, Humula Centenary Committee, 1979 Brian Carroll Michael Lynch, The Coming of the Tumbarumba Railway', in Wagga Wagga & District Historical Society Journal, No. 6 1984

Humula Station woolshed and fittings **HUM 11** Name: **Reference No:** Humula Road Address: Town/Place Humula Suburb/Locality Humula **Current Heritage Listings** Other Names **Related Places** Pastoralism **Thematic Context** Woolshed Site Type **Property Details** Oberne 8427-2-S 691 741 **Map Reference** Historical Background


Description

Substantial rectangular timber and iron woolshed with many original features in place.

Statement of Significance

An interesting example of a woolshed evidencing 19th century large-scale pastoralism, now becoming rare throughout the Wagga region. Local significance.

Photograph/Plan



Sources of Information

1

		r Boxing Ring	Reference No: HUM 12	HUM 12
		and Creek Streets		
Town/Place	Humu	la	Suburb/Locality Humula	
Other Names			Current Heritage Listings	
Related Place:	s			
Thematic Con	ıtext	Sport		
Site Type		Boxing		
Property Deta	ils			
Map Referenc	ce	Oberne 8427-2-S 694 725		
Historical Bac	kground			

This venue operated as a boxing ring in the 1950s. It was used quite often but not regularly. The first referee was the World Featherwight Champion, Jimmy Carruthers.

Description

Located on the south-east corner of Mate and Creek Streets, Humula. Remains of tiered seat supports for outdoor boxing ring.

Statement of Significance

Historical and social significance to the local community of Humula, and a rare remnant of an outdoor boxing ring. State significance.

Photograph/Plan

J



Sources of Information Jim Evans Norm Harvey Kay Simpson

Wagga	Wagga Heritage Study	7 1999		
Name:	Humula Hall	Reference No: HUM 14		
Address:	Mate Street			
Town/Place	Humula	Suburb/Locality Humula		
Other Names Related Places		Current Heritage Listings		
Thematic Cont	text Cultural site			
Site Type	Hall			
Property Detai	ls			
Map Referenc	e Oberne 8427-2-S 692 728			
Historical Bac	kground			

Originally the site of the School of Arts hall, built in 1890 by Mr W. Fraser of sawn dressed slabs or weatherboards and used for many functions. In 1948 the administration of the hall was offered to the local branch of the RSL. After the original hall was auctioned and demolished a new brick hall was built by voluntary and paid labour in 1955. Organised by the RSL and the community, it is still in use.

Description

Red brick with a gable roof and weatherboard gable ends. The walls are divided into bays by plain brick pilasters and each bay has a high window. Entry is via a recessed porch.

Statement of Significance

Social significance to the community of Humula. Local significance.

Photograph/Plan



Sources of Information

Warwick Bradley, A History of Humula, its School and the District, Humula Centenary Committee, 1979

Name:	St There	ese Roman Catholic Church	Reference No:	HUM 16
Address: Mate		reet		
Town/Place	Humula		Suburb/Locality Humula	
Other Names			Curre	nt Heritage Listings
Related Places	s			
Thematic Con	text	Religion		
Site Type		Church		
Property Deta	ils			
Map Referenc	ce	Oberne 8427-2-S 692 727		
Historical Bac	kground			
Prior to 1937	the Roman	Catholic church services were held in the Sch	ool of Arts building	The present Roman

Prior to 1937 the Roman Catholic church services were held in the School of Arts building. The present Roman Catholic church building was erected in 1936/37 with monies raised in the community. Priests travel from Tarcutta to conduct services.

Description

A simple timber building with a corrugated iron gable roof and three pairs of 8-pane casement windows to either side. Rafter ends are exposed. Well maintained.

Statement of Significance

Social significance to the Roman Catholic community of Humula. Local significance.

Photograph/Plan



Sources of Information

Warwick Bradley, A History of Humula, its School and the District, Humula Centenary Committee, 1979

Name: Humula Town Cemetery Address: Possum Plain Road		ula Town Cemetery	Reference No: H	HUM 18
		m Plain Road		
Town/Place	Hum	ula	Suburb/Locality H	Humula
Other Names			Current 1	Heritage Listings
Related Place:	s		WWCC	Draft Rural DCP 1988
Thematic Con	text	Death		
Site Type		Cemetery		
Property Deta	ils			
Map Referenc	ce	Oberne 8427-2-S 706 746		
Historical Bac	karound	1		

Historical Background

The land for this cemetery was probably donated by John Cheney of Possu m Plain, and the post and rail fence surrounding would appear to have been constructed by the Nugent brothers. John Blaxland [the brother of Gregory Blaxland of Blaxland, Wentworth and Lawson fame], is buried here.

Description

3

Ϋ́.

1

 \square

[]

This cemetery reserve is bordered with pine trees and has a timber post and two rail fence around much of its perimeter, similar to fences constructed by the Nugents. Recently the site has been renovated, with works to the 19th century graves including those of Tresilian, McCeachan, McCracken and McDonald families.

Statement of Significance

Historical and social significance to the local community of Humula and district. Local significance.

Photograph/Plan

Name:	dress: Possum Plain Road		Reference No:	HUM 19	
Address:			Suburb/Locality Humula		
Town/Place					
Other Names			Curre	ent Heritage Listings	
Related Places	5				
Thematic Con	text	Pastoralism			
Site Type		Woolshed			
Property Detai	ils				
Map Referenc	e	Oberne 8427-2-S 715 743			
Historical Bac	kground				

Formerly called O'Possum Plain. Taken up by John Cheney and subdivided post World War II. The woolshed was moved here from Carabost Station, this being half the original.

Description

The shed is timber, some of it probably original, with corrugated iron patches. To the east elevation are four 4-pane windows set high up.

Statement of Significance

Historical significance as a portion of a formerly substantial woolshed relocated to another location. Local significance.

Photograph/Plan



Sources of Information Jim Evans Norm Harvey

Name: Address:		ula Public School I Street, cnr Boundary Street	Reference No:	HUM 21 Humula
Town/Place	Hum	•	Suburb/Locality	
Other Names			Curre	nt Heritage Listings
Related Place	s			
Thematic Con	itext	Education		
Site Type		School		
Property Deta	uils			
Map Reference		Oberne 8427-2-S 689 728		
	<u> </u>			

Historical Background

The Council of Education of NSW received a request for aid from Humula [known as American Yards] Provisional School on 13 November 1878. In 1881 the school was reclassified as a Public School and a portion of land within the village was set aside for the erection of a school building. Approval was eventually given for the construction of a school building and residence, after the initial written request to the Department of Education in February 1881. The building was replaced by this building in 1918. The school presently has 11 students enrolled.

Description

Painted weatherboard with timber sash windows and corrugated iron roof. Appears to be an extended form of a school style common to the Wagga district around the 1920s.

Statement of Significance

Historical and social significance to the community of Humula and district. Local significance.

Photograph/Plan



Sources of Information

Warwick Bradley, A History of Humula, its School and the District, Humula Centenary Committee, 1979

Name: Address:		keroo Homestead keroo Road	Reference No: HUM 23
Town/Place	Hum		Suburb/Locality Humula
Other Names			Current Heritage Listings
Related Place	s		
Thematic Con	text	Pastoralism	
Site Type		Homestead	
Property Deta	ils		
Map Reference		Carabost 8426-4-N 646 699	
Historical Bac	kground	1	

Shockeroo Station was taken up by a Melbourne family, the Kiddles, and later by the McPhersons c.1949-1960. Since then the property has been owned by John and Lucy Williams. The origin of the name 'Shockeroo' is said to come from John Cheney, who, in describing a worker on the adjoining Carabost Station who was very tall with a shock of red hair and matching beard, said he would 'shock a roo'. The present building replaces a slab and hessian lined house, which was occupied by Jim Evans and his family during the 1940s.

Description

White painted brick gable roofed building dating from 1960. Attractively located within a beautiful rambling English-style established garden overlooking a man-made lake. Large mature elms which covered part of driveway to original Shockeroo homestead to the immediate north west of the present homestead. An aged and large eucalptus stands within the garden.

Statement of Significance

A fine mid twentieth century homestead building set within an attractive garden. Local significance.

Photograph/Plan



Sources of Information

Jim Evans Norm Harvey Moya Millard Lucy Williams

Name: Federation		on timber cottage	Reference No:	HUM 24
Address:	Tumbaru	imba Street, cnr Walker Street		
Town/Place	Humula		Suburb/Locality	Humula
Other Names			Curre	nt Heritage Listings
Related Places				
Thematic Conte	ext	Townships		
Site Type		House	,	
Property Details	s		·	
Map Reference		Oberne 8427-2-S 693 723		
Historical Back	ground			

Description

 \int

Ĵ

J

J

 \int

 \int

 $\left[\right]$

 $\left[\right]$

 \square

 \Box

 $\left[\right]$

[]

 $\left[\right]$

 $\left[\right]$

 \int

[]

 $\left[\right]$

 $\left[\right]$

 \int

A tiny timber Federation era cottage with an elaborate porch and timber detailing to part of its verandah. Windows are 4-pane timber. The cottage appears to be unoccupied.

Statement of Significance

This cottage is of aesthetic significance for its attention to detailing, despite its small size. Local significance.

Photograph/Plan



Sources of Information

Name:	ame: Murraguldrie Public School site		Reference No: HUM 26
Address:	Carab	post Road	
Town/Place	Murraguldrie		Suburb/Locality Humula
Other Names			Current Heritage Listings
Related Place	s		
Thematic Con	text	Education	
Site Type		School site	
Property Deta	ils	Portion 43	
Map Reference	e	Carabost 8426-4-N 568 713	
Historical Bac	kground	1	

On 13 December 1876 a parent committee comprising Charles Darby Bardwell, Patrick Carroll, Jeremiah O'Keefe,. Fredrick Abbott and Alexander MacPherson filed an application for a public school at Umbango Post Town, Murraguldrie. Jim Evans remembers riding across from Humula School as a child in the 1920s on his pony to participate at sports days at Murraguldrie School.

Description

 $\left[\right]$

1

 $\left[\right]$

 \prod

 \int

 $\left[\right]$

 \int

D

]

A rusted metal shute of approx. 1 1/2 metres remains amongst trees on the site. There are also some large *pinus radiata*, and white poplars, a scattering of bricks and a stone threshold.

Statement of Significance

Historical and social significance to the community of Umbango and district. Local significance.

Photograph/Plan



Sources of Information Jim Evans Tarcutta School Centenary, 1973

Wagga	Wagga	Heritage	Study	1999
00	00	0	<i>.</i>	

Name:	Grave of V	Villiam John Nugent	Reference No:	HUM 27
Address:	Humula R	oad		
Town/Place	Umbango	·	Suburb/Locality	Humula
Other Names			Curre	ent Heritage Listings
Related Places	5			
Thematic Cont	text L	Death		
Site Type	В	Burial site		
Property Detai	ils			
Map Referenc	ce C)berne 8427-2-S 701 844		
Historical Bac	kground			
between cart a Umbango Cre	and side rail eek, with the	agent 1842-1861, bullock wagon accident G Gundagai bridge. The grave was recently disused Wagga Wagga Tumbarumba raily	relocated to the north way line to the east.	west bank of the
The Nugent family were, and remain, prominent in this district. The grave overlooks a house ruin and a run of Nugent timber fencing [see next entry]. Between Humula and Tarcutta was designated as soldier settlement are wounded WWI soldiers and their families				

Description

 $\left[\right]$

 $\begin{bmatrix} \end{bmatrix}$

 \int

 $\left[\right]$

 $\left[\right]$

 \Box

 \int

 \square

 $\begin{bmatrix} \end{bmatrix}$

 \Box

 $\left[\right]$

 \square

 $\begin{bmatrix} \end{bmatrix}$

 $\left[\right]$

 $\left(\right)$

[]

 \int

 $\left[\right]$

 $\left[\right]$

 $\left[\right]$

Rough timber surround, timber cross with tin plate, hand-etched, attached.

Statement of Significance

Historical and social significance to the community of Humula. Local significance.

Photograph/Plan



Sources of Information Roger Belling

Name:	Wood	en gate	Reference No: HUM 29
Address:	ss: Humula Road		
Town/Place	Umba	ngo	Suburb/Locality Humula
Other Names	ì		Current Heritage Listings
Related Place	s		
Thematic Con	ntext	Township	
Site Type		Miscellaneous	
Property Deta	ails	Portion 46	
Map Referen	ce	Oberne 8427-2-S 698 828	
Historical Bac	ckground	L	
Possibily the chimney.	farm en	trance gate to 'Ivy view ' photographed in t	he 1970s. A slab homestead with a large brick


Description

A dilapidated wooden gate lying beside the road where the Umbango village once stood.

Statement of Significance

Historical significance as a vestigial remnant of an earlier settlement of which little trace is visible. Local significance.

Photograph/Plan



Sources of Information RogerBelling Jill Morrow

Name:	Nissen Hut	Reference No: KAP 02
Address:	Administration Area	
Town/Place	Kapooka Military Area	Suburb/Locality Kapooka
Other Names		Current Heritage Listings
Related Place:	s	
Thematic Con	itext	
Site Type		
Property Deta	ils	
Map Referenc	Lake Albert 8327-1-S 255 094	
Historical Bac	kground	

This is the only remaining structure from the period when the Royal Australian Engineers'Training Centre was established in 1941. Now known as the Kapooka Military Area.

Description

]

 \Box

 $\left[\right]$

 \int

 \Box

 $\left[\right]$

 $\left[\right]$

 \int

Corrugated galvanised iron traditional Nissen hut, with timber trim. In excellent condition. Now used as a military museum relating to Kapooka's history.

Statement of Significance

This Nissen hut is the only remnant of the earliest buildings constructed at the Kapooka Military Area. Local siginificance.

Photograph/Plan



Sources of Information History of Wagga Wagga, Keith Swan Base Commander

Kyeamba Police residence/Angel's residence Name: **Reference No:** Hume Highway Address: Kyeamba Town/Place Suburb/Locality Kyeamba

Kyeamba Police residence

Exterior of the section added on to the former police residence by the Angels.

Interior of the section added on to the former police residence by the Angels.

Prepared by Peter Freeman Pty Ltd, Conservation Architects & Planners, Canberra, in association with Ms Sherry Morris, Historian, Wagga Wagga, and Dr Gary Richards, Planner, Canberra.



KYE 01

Name: Address:	2	mba Station cemetery e Highway	Reference No:	KYE 03	
Town/Place	Kyea		Suburb/Locality	Kyeamba	
Other Names			Curre	ent Heritage Listings	
Related Place	s		WWG	CC Draft Rural DCP 1988	
Thematic Con	ntext	Death			
Site Type		Cemetery			
Property Deta	ils				
Map Reference Kyeamba 8427-3-S 539 767					
Historical Bac	koround	3			

Historical Background

The cemetery was first recorded in 1853, with the note '... about 20 people buried in area shaded...'. The site is vestigal, although it is still marked on Parish maps. Until recently, the site was marked by white granite stones at each corner.

Description

The four graves are marked by granite headstones, and two have four rail fenceposts. There is a large rhododendron on the site. The cemetery contains the graves of Isabella Jane Smith [1859-1924]; John Smith [d.1879] and Annie Wilde, his wife [d.1886]; Thomas Smith [d.1855, aged 20], also four brothers who died in their infancy; and Alick, son of John and Ann Smith [1848-1919].

Statement of Significance

The Kyeamba Station complex is of State significance as the site of an early settlement and for its assocation with the establishment of viticulture in the Colony of NSW. The site comprises a number of cohesive elements and extant remnants from the earliest commercial and agricultural activities which were undertaken there.

Photograph/Plan



Sources of Information

J.H. Winston-Gregson, Colonial Archaeology in the Eastern Riverina, MA Thesis, ANU, 1982 Mr Bruce Palmer Mr Tony Palmer Tarcutta School Centenary, 1973

Name: Kyeamba Station homestead Address: Hume Highway			Reference No: KYE 04		
Town/Place	Kyeamb		Suburb/Locality	Kyeamba	
Other Names			Curre	nt Heritage Listings	
Related Places			WWC	CC Draft Rural DCP 1988	
Thematic Cont	ext	Pastoralism/Agriculture			
Site Type Station complex		Station complex			
Property Detail	ls				
Map Reference		Kyeamba 8427-3-S 542 766			

Historical Background

The homestead has been constructed in five phases. The first phase was the granite core constructed in 1843; a sandstock brick south wing was constructed in 1872; a large east wing and small bay window west wing and two south facing verandahs were added c1890; a concrete verandah on three sides, replacement of a verandah at centre south with fibro infill, erection and a meat safe and oven in brick c1920-1930; and detail modifications such as new tankstand and introduction of plastic paint to wall surfaces post 1948 [which has resulted in rising damp].

Description

The homestead has a granite core with extensions in brick, fibro and concrete. Interior walls are painted or rendered or plaster sheet. The ceilings are plater. Floors are flag or tongue and groove or cement. Roof is corrugated iron.

Statement of Significance

The Kyeamba Station complex is of State significance as the site of an early settlement and for its association with the establishment of viticulture in the Colony of NSW. The site comprises a number of cohesive elements and extant remnants from the earliest commercial and agricultural activities which were undertaken there.

Photograph/Plan



Sources of Information

J.H. Winston-Gregson,'Colonial Archaeology in the Eastern Riverina', MA Thesis, ANU, 1982 Mr. Tony Palmer

Name: Address:	Kyeamba Station stable and machinery shed Hume Highway	Reference No: KYE 06		
Town/Place	Kyeamba	Suburb/Locality Kyeamba		
Other Names		Current Heritage Listings		
Related Places	S	WWCC Draft Rural DCP 1988		
Thematic Con	text			
Site Type				
Property Deta	ils			
Map Reference	e Kyeamba 8427-3-S 542 768			
Historical Bac	kground			

Shed built 1972 to replace timber buggy house. Stable probably c.1840s. An undated early sketch shows a smithy on shed site.

Description

Stable and machinery shed: stable is tuckpointed granite ashlar with corrugated metal roof, weatherboard gable and stone floor. Shed is steel with concrete floor.

Statement of Significance

The Kyeamba Station complex is of State significance as the site of an early settlement and for its assocation with the establishment of viticulture in the Colony of NSW. The site comprises a number of cohesive elements and extant remnants from the earliest commercial and agricultural activities which were undertaken there.

Photograph/Plan



Sources of Information

J.H. Winston-Gregson,Colonial Archaeology in the Eastern Riverina, MA Thesis, ANU, 1982

Kyeamba Station wine press and cellar Name: **KYE 08 Reference No:** Address: Hume Highway Kyeamba Town/Place Suburb/Locality Kyeamba **Current Heritage Listings** Other Names WWCC Draft Rural DCP 1988 **Related Places Thematic Context** Site Type Portion 2 **Property Details** Map Reference Kyeamba 8427-3-S 542 768 **Historical Background**

The wine press was constructed c.1850, coincident with the expansion of John Smith's vineyard. The western extension was a distillery, which was completed in 1872, although brandy had been produced since at least 1868. Wine and spirit production ceased in 1879. The southern extension to the building is a machine workshop dating to the 1950s, but the remnant of a small gable roof wind with a timber floor is visible above the cellar. The architectural style of the dormitory construction suggests that it may have been erected in the 1890s.

Description

This building was constructed of granite ashlar in mud mortar, pointed with cement mortar, with timber floor and bark ceiling. West extension has sandstock brick inserts around door and windows and t&g floor and ceiling. South wing, with timber floor and stone cellar entrance, is now enclosed in a concrete floor lean-to workshop. The north extension is a 3-room clapboard dormitory with cgi hip roof over shingles, concrete floor and wire chicken run. The main cellar is whitewashed, with sandstock floor. Access to the west wing cellar has been bricked up.

Statement of Significance

The Kyeamba Station complex is of State significance as the site of an early settlement and for its assocation with the establishment of viticulture in the Colony of NSW. The site comprises a number of cohesive elements and extant remnants from the earliest commercial and agricultural activities which were undertaken there.

Photograph/Plan

Sources of Information

J.H. Winston-Gregson, Colonial Archaeology in the Eastern Riverina, MA Thesis, ANU, 1982

Prepared by Peter Freeman Pty Ltd, Conservation Architects & Planners, Canberra, in association with Ms Sherry Morris, Historian, Wagga Wagga.

Name:	Vineyard and wine shanty site [Koinglo West]	Reference No:	KYE 10
Address: Hume Highway			
Town/Place	Kyeamba	Suburb/Locality	Kyeamba
Other Names		Curre	nt Heritage Listings
Related Places			
Thematic Conte	ext		
Site Type			
Property Detail	s Portion 90, Kyeamba		
Map Reference	Kyeamba 8427-3-S 531 752		
Historical Back	ground		

This early 20th century vineyard was established by Ferederic Carl Diebert on a former water reserve, and was apparently well known despite being unlicensed, unpublicised and away from the main road. There was also a hut located on the site, probably Diebert's home, which had corrugated metal walls lined with linoleum. The hut was inhabited until its demolition in 1965. The vineyard was probably the supplier for another shanty on Tantanoola Station on the Tumbarumba Road. The property was deserted by 1947, and by 1949 was used for growing wheat and grazing sheep. The site hasn't been ploughed

Description

The shanty site consists of a prolifically fruiting mandarin and line of deciduous fruit trees leading to a conifer clump [the shanty site], with three dams, one of which is full of barrel hoops and machinery. There are also a derelict dray and various other abandoned objects in the area.

Statement of Significance

Historical significance as the site of an early vineyard and unlicensed wine shanty. Local significance.

Photograph/Plan



Sources of Information

Mr Noel Angel J.H. Winston-Gregson, Colonial Archaeology in the Eastern Riverina, MA Thesis, ANU, 1982

Name:	Port Ph	illip Road [south of Kyeamba Station]	Reference No:	KYE 12
Address:	Hume I	lighway [off]		
Town/Place	Kyeaml	Da	Suburb/Locality	Kyeamba
Other Names			Curre	nt Heritage Listings
Related Place	s			
Thematic Context		Transport		
Site Type		Road		
Property Details		Portions 2, 4 Kyeamba		
Map Reference		Kyeamba 8427-3-S 541 753 to 542 766		
Historical Bac	kground			
The most northerly section of the Port Phillip Road to be surveyed by Townsend before his appointme Surveyor General. Notification was delivered to him at Kyeamba Station and the survey was never of 1917 the route from Sydney to Melbourne was formally aligned away from this route but portion plan the present line was already in use by 1877. The terrace is very faint although used as a farm track be Kyeamba Station and 542 764 - this segment is marked on the CMA map. The south end of the road di travelling stock and camping reserve at the point where it would have diverged form the present line				vas never completed. In ortion plans indicate that in track between the road disappears in a
Description				
Parallel to Kv	eamba Cr	eek approx, 60 m east of creek bed. Slight te	rrace, vegetation chan	ge, terrace is

approximately 5 metres wide and blurred by ploughing. [Not located, information taken from J.H. Winston-Gregson study.]

Statement of Significance

Historical significance as remnant of the first surveyed road between Sydney and Melbourne. State significance.

Photograph/Plan

Sources of Information

J.H. Winston-Gregson, 'Colonial Archaeology in the Eastern Riverina', MA Thesis, ANU, 1982

Name:	Concret	e silos	Reference No:	LAD 01	
Address: Tumbarumba Road		umba Road [Kyamba Street]			
Town/Place	Ladysm	hith	Suburb/Locality	Ladysmith	
Other Names			Curre	nt Heritage Listings	
Related Places	5				
Thematic Con	text	Agriculture			
Site Type		Silos			
Property Detai	ils				
Map Referenc	e	Coreinbob 8427-4-S 467 041			
Historical Bac	kground				

Bulk handling of wheat in NSW began in 1918 with the opening of the first public silo at Peak Hill. In 1916 the Government passed the Grain Elevator Act which provided for the erection of many of these country silos as it was considered that bulk handling of the grain would be far more efficient for all concerned than the handling of bagged wheat.

Description

In 1931 the concrete silos with a capacity of 800 tonnes was erected. It was elevator driven by a series of sheaved ropes with a 16 hp Ronaldson and Tippet kerosene engine. This was replaced with an electric motor in the 1950s. In 1980 the rope drive was removed and individual electric drivers fitted.

Statement of Significance

These concrete silos, were are commonly found dotted along railway lines, are the first structures associated with large-scale grain handling in the region and have a landmark quality. Local significance.

Photograph/Plan



Sources of Information

A History of Ladysmith and District, Ladysmith Centenary Committee, 1981

Name:			Reference No: LAD 03		
Address:					
Town/Place	Lady	smith	Suburb/Locality Ladysmith		
Other Names		Former Stationmaster's residence	Current Heritage Listings		
Related Place	s				
Thematic Con	ıtext	Townships/Railways			
Site Type		Stationmasters House			
Property Deta	ils				
Map Reference	ce	Coreinbob 8427-4-S			
Historical Bac	kground	1			
		e the Stationmaster at the opening of the Wagg ilway employees and now being sympathetics		17.	

Description Timber cottage with various timber outbuildings.

Statement of Significance

This timber cottage has high aesthetic value. Local significance.



Sources of Information Mrs. G. Goldspink

Name: Address:		l residence ra Road [fronting Tumbarumba Road]	Reference No: LAD 05	
Town/Place Ladys			Suburb/Locality Ladysmith	
Other Names			Current Heritage Listings	
Related Places		Former Ladysmith Public School/ Residence		
Thematic Con	ıtext	Education		
Site Type		School residence		
Property Deta	ils			
Map Referen	ce	Coreinbob 8427-4-S 469 052		

Historical Background

The school and its attached residence were constructed of brick in 1883. It was initially called the Alfredtown Public School and the name was changed in 1912 to avoid confusion which resulted from the establishment of a post office in the village under the name of Ladysmith. Initially built as a school/residence it provided accommodation for 35 pupils. In 1917 after various alterations it became exclusively a school residence.

Attributed to the work of Charles Hardy, similiar in design to the school residence in Gresham Street Tarcutta.

Description


 \bigcup

A brick residence with a corrugated iron hip roof [appears to have been recently renewed, there is no chimney only a flue]. Twelve pane windows have flat arches over, and there is a timber post supported verandah tot he front elevation.

Statement of Significance

Historical and social significance to the community of Ladysmith and district. Local significance.

Photograph/Plan



Sources of Information Ray Davies

Name: Address:	Ladysm Kyeamb	ith Memorial Hall a Street	Reference No:	LAD 07	
Town/Place	Ladysm	ith	Suburb/Locality Ladysmith		
Other Names			Curre	ent Heritage Listings	
Related Places					
Thematic Context		Cultural site			
Site Type		Hall			
Property Detail	ls				
Map Reference		Coreinbob 8427-4-S 465 035			

Historical Background

An important community focus. First stage of hall opened 5 August 1925. After enthusiastic fund-raising schemes, around 1946 it was decided to extend, with further fund-raising until the building was completed. Opened by NSW Governor Sir John Northcott on 11 June 1956.


Description

Occupying a large double block on the corner of Kyeamba Street and Tywong Street. Concrete construction in the Inter-War Functionalist style, by local residents with a building contractor.

Statement of Significance

Historical significance as the only hall of its type within the area and social significance to the Ladysmith and district community. Local significance.

Photograph/Plan



Sources of Information

A History of Ladysmith and District, Ladysmith Centenary Committee, 1981

Ladysmith railway station, shed, points and siding Name: LAD 08 **Reference No:** Kyeamba Street Address: Ladysmith Town/Place Suburb/Locality Ladysmith

Ladysmith station siding.

Ladysmith station points change levers.

Prepared by Peter Freeman Pty Ltd, Conservation Architects & Planners, Canberra, in association with Ms Sherry Morris, Historian, Wagga Wagga, and Dr Gary Richards, Planner, Canberra.







Ladysmith station store shed.

Name: Address:		odist Church tta Street, cnr Cunningdroo Street	Reference No:	LAD 10	
Town/Place		smith	Suburb/Locality	Ladysmith	
Other Names			Current Heritage Listings		
Related Place:	s				
Thematic Context		Religion			
Site Type		Church			
Property Deta	ils				
Map Referenc	ce	Coreinbob 8427-4-S 468 036			
-					

Historical Background

The land for this church was donated by Mr Brunskill in 1959 and the church was transported here from Forest Hill by members of the community. Opened on 13 December 1959 by Rev. E.A. Bennett, with a large crowd in attendance. In 1977 became the Uniting Church.

Description

Simple white-painted timber church building surrounded by exotic trees. There are simple Gothic windows to each side elevation. There is no name sign and the church appears to be unused.

Statement of Significance

Historical and social significance to the Ladysmith and district community. Local significance.

Photograph/Plan



Sources of Information

A History of Ladysmith and District, Ladysmith Centenary Committee, 1981

Prepared by Peter Freeman Pty Ltd, Conservation Architects & Planners, Canberra, in association with Ms Sherry Morris, Historian, Wagga Wagga.

The Club	Reference No:	LAK 01	
Laurel Road			
Lake Albert	Suburb/Locality	Lake Albert	
	Curre	nt Heritage Listings	
xt			
Lake Albert 8327-1-S 359 105			
round			
	The Club Laurel Road Lake Albert tt Lake Albert 8327-1-S 359 105 round	Laurel Road Lake Albert Suburb/Locality Curre	

Built 1890. Now part of Brightling Lodge.

Description


This small building is located at the rear of a modern house, to the centre of a subdivision. It is a small brick building with one four panel door and two French doors to the front elevation. There are chimneys to either end.

Statement of Significance

A building of historical and aesthetic value to the local community. Local significance.

Photograph/Plan

Sources of Information



Name:	Buller	nbong Private Cemetery	Reference No: LOC 01	LOC 01	
Address:	Address: Lockhart Road				
Town/Place Bullenbo		lbong	Suburb/Locality Lockhart	Lockhart	
Other Names			Current Heritage L	istings	
Related Place	S				
Thematic Context		Death			
Site Type		Cemetery			
Property Deta	ils				
Map Reference		Lockhart 8227-N 940 096			
Historical Bac	kground	l			

The Davidsons settled at Bullenbong as early as February 1844. They lived first in a tent and later built and leased a hotel, stables and blacksmith shop which all served as a changing station on the Deniliquin to Wagga mail route. They became the largest landholders in the district and were among the first in the district to erect rabbit proof fencing. The first burial in the cemetery took place in 1854. Predominantly Davidson family members. Bullenbong was divided up in 1910. The present owner Mr Ray Bergmeier purchased the property from the Davidson family in 1949. The Bullenbong Private Cemetery was referced with a piping and mesh fence in 1963 by Mr Bergmeier.

Description

A small cemetery containing 12 headstones commemorating 19 people. The earliest burial would appear to be that of Margaret Davidson who died on 14 June 1854 aged 14 years and 2 months. The surrounding fence of wire mesh and galvanised iron pipe. There are eucalypt, peppercorn and boree trees in the vicinity.

Statement of Significance

This small cemetery is a poignant reminder of a formerly large pastoral family and of the hardships of rural life during the nineteenth century. Local significance.

Photograph/Plan



Sources of Information

Jill Morrow Ray Bergmeier Paul Bergmeier Daily Advertiser, 23 September 1995

Prepared by Peter Freeman Pty Ltd, Conservation Architects & Planners, Canberra, in association with Ms Sherry Morris, Historian, Wagga Wagga.

Name: Brookdale hall and tennis courts Address: Town/Place Brookdale Other Names		ale hall and tennis courts	Reference No: LOC 02	
		lale	Suburb/Locality Lockhart	
			Current Heritage Listings	
Related Places	5			
Thematic Con	text	Cultural site		
Site Type		Hall and tennis courts		
Property Detai	ils			
Map Referenc	e	Lockhart 8227-N 883 126		
Historical Bac	kground			

 \int

A simple gable roofed and corrugated iron clad hall building with four-pane timber sash windows. There is a skillion addition to the west elevation and a gable roofed addition to the south. Nearby are two gravel tennis courts.

Statement of Significance

Community halls and tennis courts such as these form an important focus for recreation in rural communities. Local significance.

Photograph/Plan



Sources of Information