



Toonga shearers' quarters, Tarcutta. PF 1999 photograph

WAGGA WAGGA CITY COUNCIL RURAL HERITAGE STUDY VOLUME 2: INVENTORY PART 4

TARCUTTA THE GAP THE ROCK URANQUINTY YARRAGUNDRY

PETER FREEMAN PTY LTD
CONSERVATION ARCHITECTS / PLANNERS • CANBERRA



WAGGA WAGGA CITY COUNCIL RURAL STUDY

VOLUME 2: INVENTORY PART 4

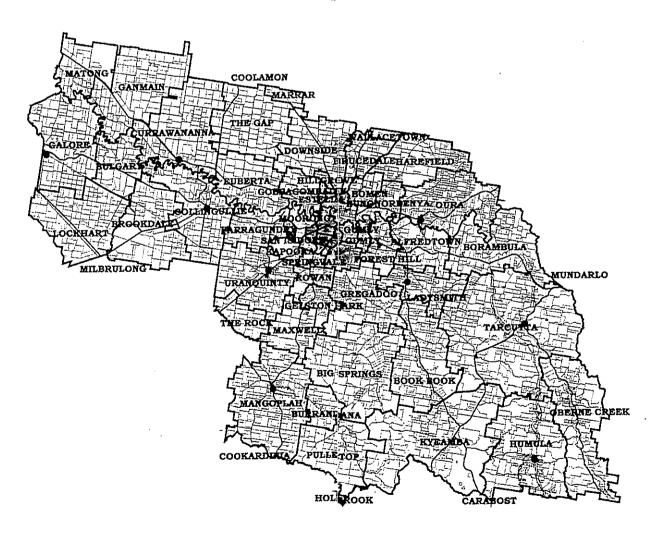
00121

THE RURAL INVENTORY

THE INVENTORY STRUCTURE

Inventory data sheets have been prepared for those buildings, sites or landscape elements of significance which have been identified within the rural areas of the City of Wagga Wagga. In order to present this volume of information in a coherent manner the rural inventory has been ordered into localities, which correspond with the postal addressing system which is to be implemented by the Wagga Wagga City Council.

These localities are as follows, and their boundaries are outlined on the map below:



Map of the Wagga Wagga City Council area, showing localities. Source: WWCC

METHODOLOGY

A standard inventory form has been used for the recording of all rural heritage items. This form records the following information:

Name

Name of site/item

Address

Street address

Town/place

Town or area

Locality

Locality determined according to the Wagga Wagga City Council rural address

system

Other names

Earlier or informal names

Current heritage listings

Current listing includes the following registers:

Australian Heritage Commission National Trust of Australia [NSW] Wagga Wagga City Council Heritage Council of NSW

RAIA Register of 20th Century Buildings

Related places

Thematic context

Thematic context drawn from the NSW

Historical Themes

Site type

Type of site, ie Church, Hall etc

Property details

Real property description [where known]

Map reference

AMG reference [where property details not

available]

Historical background

Drawn from readily available sources; from existing citations; or from this study's Thematic

Environmental History

Description

Statement of significance

Photograph/Plan

One photograph or plan is included for most entries, extra photo pages are included for some

entries.

Sources of information

ARRANGEMENT OF THE RURAL INVENTORY ITEMS

The rural inventory has been placed within one volume [Parts 1 to 4], as follows.

Volume 2 Part 1

Alfredtown	ALF
Ashmont	ASH
Belfraydon	BEL
Big Springs	BIG
Bomen	BOM
Book Book	BOO
Borambula	BOR
Brucedale	BRU
Bulgary	BUL
Burrandana	BUR
Cartwright's Hill	CAR
Charles Sturt Uni	CHA
Collingullie	COL
Currawarna	CUR
Downside	DOW
Euberta	EUB

Volume 2 Part 2

Eunonyhareenyha	EUN
Forest Hill	FOR
Galore	GAL
Ganmain	GAN
Gregadoo	GRE
Gumly Gumly	GUM
Humula	HUM
Kapooka	KAP
Kyeamba	KYE
Ladysmith	LAD
Lake Albert	LAK
Lockhart	LOC

Volume 2 Part 3

Mangoplah	MAN
Matong	MAT
Maxwell	MAX
Moorong	MOO
Oberne Čreek	OBE
Oura	OUR
Pulletop	PUL
Rowan	ROW

Volume 2 Part 4 [this volume]

Tarcutta	TAR
The Gap	TGA
The Rock	TRO
Uranquinty	URA
Yarragundry	YAR

RURAL INVENTORY INDEX

The following list includes all items included within the rural inventory. Those items which are to be found within Part 4 of Volume 2 are in bold type.

ALF 01	Old Glandore Homestead and outbuildings	Alfredtown
ALF 02	The Shanty	Alfredtown
ASH 01	Best family cemetery	Ashmont
BEL 01	Belfrayden silos	Belfrayden
BIG 01	Big Springs [1988 DCP homestead and outbuildings]	Big Springs
BIG 01	Big Springs woolshed and yards	Big Springs
BIG 03	Cox cottage ruin	Big Springs
BIG 03	Livingstone Gully School [former]	Big Springs
BOM 01	Bomen Railway Station	Bomen
BOM 02	Bomen Stationmaster's Residence	Bomen
BOM 03	Brooklyn	Bomen
BOO 01	Book Book Public School site	Book Book
BOO 02	Book Book Station early homestead site	Book Book
BOO 03	Book Book Station gardener's cottage	Book Book
BOO 04	Book Book Station homestead and entrance gates	Book Book
BOO 05	Book Book Station woolshed complex	Book Book
BOO 06	Book Book tennis court	Book Book
BOO 07	Hayshed	Book Book
BOR 01	Tarra Wingee and outbuildings	Borambola
BOR 02	Borambola	Borambola
BOR 03	Borambola Hall	Borambola
BOR 04	Borambola Park outbuildings	Borambola
BOR 05	Borambola woolshed	Borambola
BOR 06	Old Borambola	Borambola
BOR 07	Tennis courts and clubhouse	Borambola
BOR 08	Bungarabee	Lower Tarcutta
BOR 09	Lower Tarcutta settlement site	Lower Tarcutta
BOR 10	Stone culvert	Lower Tarcutta
BOR 11	Lower Tarcutta cemetery	Lower Tarcutta
BOR 12	Remains of former Adelaide Road	Lower Tarcutta
BRU 01	Brucedale hall and tennis courts	Brucedale
BRU 02	Brucedale Public School [former]	Brucedale
BRU 03	Holy Family Chapel	Brucedale Brucedale
BRU 04 BRU 05	Hopevale Pine Ridge cottage	Brucedale
BRU 05	Shepherds concrete silos	Shepherds
	Bulgary Provisional School [former]	Bulgary
BUL 01		Burrandana
BUR 01	Burrandana Siding building Burrandana school site and tennis court	Burrandana
BUR 02 BUR 03	Burrandana hall and tennis court	Burrandana
	Wattle Vale	
CAR 01		Cartwrights Hill CSU
CHA 01	Cobb elevator and granary building foundations	CSU
CHA 02 CHA 03	Former cannery Olive trees	CSU
CHA 04	Former Experiment Farm manager's residence	CSU
COL 01	Roman Catholic Church	Collingullie
COL 01	Collingullie playground sign	Collingullie
COL 02	St Margaret's Uniting Church	Collingullie
COL 04	Berryjerry homestead	Collingullie
COL 05	Yarragundry woolshed	Collingullie
COL 06	Sarsfield Park	Collingullie
COL 07	Collingullie Hall	Collingullie
COL 08	Collingullie School	Collingullie
COL 09	Timber bridge	Collingullie
COL 10	Pine tree and fence post	Collingullie
COL 11	Selector's cottage on Piney Grove	Uranquinty
CUR 01	Currawarna Public School	Currawarna
	Trans., waste a waste white	

CUR 02	Currawarna Community Centre	Currawarna
CUR 03	Currawarna Cemetery	Currawarna
DOW 01	Downside hall and recreation ground	Downside
DOW 02	St Stephen's Uniting Church	Downside
DOW 03	Downside shooting range	Downside
EST 01	Estella house, outbuildings and stables	Wagga Wagga
EUB 01	Timber and slab building on Riverslie	Euberta
EUB 02	Euberta community centre [former school]	Euberta
EUB 03	Euberta hall, tennis courts and recreation reserve	Euberta
EUB 04	Rathmount	Malebo
EUB 05	Windy Hill pise house	Malebo
EUB 06	Malebo park pise house, well and sawmill [RNE?]	Malebo Malebo
EUB 07	Malebo School [former]	
EUN 01 EUN 02	Kurrajong woolshed and shearers' quarters Hareenyha slab shed	Eunonyhareenyha Eunonyhareenyha
EUN 03	Inglebrae	Eunonyhareenyha
EUN 04	Eunonyhareenyha cottage and 1920 cottage	Eunonyhareenyha
EUN 05	Numeralla Park	Eunonyhareenyha
FOR 01	Cowell and Saxon family graves	Forest Hill
FOR 02	Timber railway bridge	Forest Hill
FOR 03	RAAF Base gatehouse	Forest Hill
GAL 01	Arajoel Siding grain silos	Arajoel
GAL 02	Hill Plain blacksmith's shop	Galore
GAL 03	Wagingoberembee graves	Galore
GAL 04	Wagingoberembee log shed	Galore
GAL 05	Church of St Michael's and Angels	Galore
GAL 06	Galore Siding	Galore
GAL 07	Roman Catholic Church	Galore
GAL 08	Galore Hall and tennis courts	Galore Galore
GAL 09 GAN 01	Arajoel Homestead complex Ganmurra bridge	Ganmurra
GAN 01 GAN 02	Glen Eith Park stables	Kockibitoo
GAN 03	Kockibitoo School [former]	Kockibitoo
GAN 04	Mangain Reserve shooting range	Mangain
GRE 01	Gregadoo Station complex	Gregadoo
GRE 02	Stone ruin	Gregadoo
GRE 02	Ivy Dale	Gregadoo
GRE 02	Ivy Dale woolshed	Gregadoo
GUM 01	Gumly Gumly homestead	Gumly Gumly
GUM 02	St Ninian's Church	Gumly Gumly
HUM 01	Federation timber residence	Humula
HUM 02	Humula recreation ground and meeting room	Humula
HUM 03	Humula recreation ground entrance gates	Humula
HUM 04 HUM 05	Chinaman's Hill Carabost Creek Chinese mine sites	Humula Humula
HUM 06	Cottage	Humula
HUM 07	Humula Hotel ruin	Humula
HUM 08	Tin Shed Hotel ruin	Humula
HUM 09	Railway bridge	Humula
HUM 10	Humula Station	Humula
HUM 11	Humula Station woolshed and fittings	Humula
HUM 12	Former boxing ring	Humula
HUM 13	CWA Rooms [former]	Humula
HUM 14	Humula Hall	Humula
HUM 15 HUM 16	Humula post office St Therese Roman Catholic Church	Humula Humula
HUM 17	Union Church	Humula
HUM 18	Humula Cemetery	Humula
HUM 19	Possum Plain woolshed	Humula
HUM 20	Humula Galvin Tennis Club	Humula
HUM 21	Humula Public School	Humula
HUM 22	Cheney graves	Humula
HUM 23	Shockeroo Homestead	Humula
HUM 24	Federation timber cottage	Humula
HUM 25	Butcher shop	Humula

	26 11 D 12 O 1 1 4	3.6 1.1 *
HUM 26	Murraguldrie Public School site	Murraguldrie
HUM 27	William John Nugent grave [relocated]	Umbango
HUM 28	Nugent fences	Umbango
HUM 29	Wooden gate [Umbango village]	Umbango
KAP 01	Kapooka railway bridge	Kapooka Kapooka
KAP 02	Nissen hut	Kapooka
KYE 01	Kyeamba Police residence/Angel's residence	Kyeamba
KYE 02	Kyeamba South homestead	Kyeamba K
KYE 03	Kyeamba Station cemetery	Kyeamba
KYE 04	Kyeamba Station homestead	Kyeamba
KYE 05	Kyeamba Station seed bin	Kyeamba
KYE 06	Kyeamba Station stable and machinery shed	Kyeamba Kyeamba
KYE 07	Kyeamba Station vineyard	Kyeamba Kyroombo
KYE 08	Kyeamba Station wine press and cellar	Kyeamba Kyeamba
KYE 09	Kyeamba Station workmen's quartes	Kyeamba Kyeamba
KYE 10	Vineyard and wine shanty site [Koinglo West]	Kyeamba
KYE 11	Kilgowla Old Post Office site	
KYE 12	Port Phillip Road [south of Kyeamba Station]	Kyeamba Kyeamba
KYE 13	Twisted chimney	
LAD 01	Concrete silos	Ladysmith
LAD 02	Church of Our Lady	Ladysmith
LAD 03	Stationmaster's residence [former]	Ladysmith
LAD 04	St Saviour's Anglican Church	Ladysmith
LAD 05	School residence [former]	Ladysmith
LAD 06	General store and residence	Ladysmith
LAD 07	Ladysmith Memorial Hall Reilway at the people and siding	Ladysmith
LAD 08	Railway station, shed, points and siding	Ladysmith
LAD 09	Lothlorien Mothodist Church	Ladysmith
LAD 10	Methodist Church	Ladysmith Ladysmith
LAD 11	Public School	
LAK 01	Allonby	Forest Hill
LAK 02	St Peter's Anglican Church	Lake Albert
LAK 03	The Club	Lake Albert
LOC 01	Bullenbong private cemetery	Bullenbong
LOC 02	Brookdale hall and tennis courts	Brookdale
MAN 01	Lutheran Church cemetery	Mangoplah
MAN 02	Lutheran Church site	Mangoplah
MAN 03	General store and residence	Mangoplah
MAN 04	Mangoplah silos and grain storage shed	Mangoplah Mangoplah
MAN 05	Mangoplah Station complex	Mangoplah Mangoplah
MAN 06	Mangoplah Hall	Mangoplah Mangoplah
MAN 07	Mangoplah Public School Mangoplah PS former teacher's residence	
MAN 08 MAN 09	Scots Uniting Church	Mangoplah Mangoplah
MAN 10	Mangoplah Hotel	Mangoplah Mangoplah
MAN 11	Store [former] and residence	Mangoplah
MAN 12	Mangoplah cenotaph	Mangoplah
MAN 13	St Michael Archangels Roman Catholic Church	Mangoplah
MAN 14	Mangoplah Recreation Ground	Mangoplah
MAN 15	Kilmonin	Mangoplah
MAT 01	Deepwater homestead and shed complex	Matong
MAT 02	Deepwater woolshed and well	Matong
MAX 01	Gillamagong	Maxwell
MAX 01	Fleetwood and almond orchard	Sandy Creek
MAX 03	Little Sandy Creek slab cottage and woolshed	Sandy Creek
MOO 01 MOO 02	Moorong Station ruins Tobacco kiln	Moorong
	· · · · · · · · · · · · · · · · · · ·	Wagga Wagga
OBE 01	Galvin graves	Oberne
OBE 02	Janey Harvey's cottage and outbuildings	Oberne Oberne
OBE 03	Milk can collection box Bardwoll family graves	Oberne Oberne
OBE 04	Bardwell family graves	
OBE 05	Grandpa's Hill and Chinaman's Creek	Oberne Oberne
OBE 06	Oberne Hall Oberne House ruin	Oberne Oberne
OBE 07		
OBE 08	Oberne tennis courts and school site	Oberne

OBE 09	Dellhaven	Oberne
OBE 10	Oberne Valley cultural landscape	Oberne
OBE 11	St Albans Lucas Memorial Church	Westbrook
OBE 12	Westbrook Public School site	Westbrook
OBE 13	Westbrook PMG building	Westbrook
OUR 01	Oura community centre and tennis courts	Oura
OUR 02	Oura Station homestead	Oura
OUR 03	Scots Church	Oura
OUR 04	Brick cottage	Oura
OUR 05	Pise cottage	Oura
PUL 01	Mud brick ruin	Pulletop
PUL 02	Pulletop Siding	Pulletop
PUL 03	Pulletop Station homestead ruin	Pulletop
PUL 04	Pulletop Station manager's cottage [former chapel]	Pulletop
PUL 05 PUL 06	Cressy Farm Knox Union Church	Pulletop Pulletop
PUL 07	Wandoo stone cottage	Westby
PUL 08	Railway cutting	Westby
PUL 09	Westby railway station and turntable site	Westby
PUL 10	Westby school site and pise cottage	Westby
PUL 11	Wingelo yards	Westby
PUL 12	Stone ruin	Westby
ROW 01	Rowan	Wagga Wagga
TAR 01	Tennis courts	Keajura
TAR 02	St Columba's Presbyterian Church	Tarcutta
TAR 03	Inflammable liquid store	Tarcutta
TAR 04	Tarcutta Public School	Tarcutta
TAR 05	Cynthia Street corrugated iron cottage	Tarcutta
TAR 06	Cynthia Street slab cottage	Tarcutta
TAR 07	Cynthia Street slab and timber shed	<u>T</u> arcutta
TAR 08	St Mark's Mate Memorial Church	Tarcutta
TAR 09	St Mark's Mate Memorial Church graves	Tarcutta
TAR 10	Tarcutta Cemetery	Tarcutta
TAR 11	Tarcutta school and residence [former] Hambledon Homestead	Tarcutta Tarcutta
TAR 13	Hambledon outbuildings	Tarcutta
TAR 14	Tarcutta Inn [former]	Tarcutta
TAR 15	Tarcutta Railway Station complex	Tarcutta
TAR 16	Tarcutta Railway Station complex and former shop	Tarcutta
TAR 17	Tarcutta House	Tarcutta
TAR 18	Elizabeth Nugent grave on 'College Creek'	Tarcutta
TAR 19	Toonga Homestead	Tarcutta
TAR 20	Toonga shearers' quarters	Tarcutta
TAR 21	Wynyard woolshed	Tarcutta
TAR 22	Chinese clearing site	Tarcutta
TAR 23	Edwards Siding, bridge and abandoned railway line	Tarcutta
TAR 24 TAR 25	Split log fence Tennis courts, Breaden Sportsground	Tarcutta
TAR 26	Sydney Street corrugated iron shop [former]	Tarcutta Tarcutta
TAR 27	Sydney Street butcher shop	Tarcutta
TAR 28	CWA Hall	Tarcutta
TAR 29	Post office [former]	Tarcutta
TAR 30	Sydney Street house and forme store	Tarcutta
TAR 31	Police Station	Tarcutta
TAR 32	Sydney Street slab house	Tarcutta
TAR 33	St Francis Xavier Roman Catholic Church	Tarcutta
TAR 34	Tarcutta Hotel	Tarcutta
TAR 35	Tarcutta Memorial Hall	Tarcutta
TAR 36	Tarcutta Store/Cafe	Tarcutta
TAR 37	Sydney Street timber store	Tarcutta
TAR 38	Truckies' memorial	Tarcutta
TAR 39	Sydney Street commercial building [fmr CBC bank]	Tarcutta
TAR 40 TAR 41	Brooklyn woolshed	Tarcutta
1 WW 3T	Umbango Siding	Umbango

TGA 01	Cottee recreation reserve	Cottee
TGA 02	Flowerdale School	Flowerdale
TGA 03	The Gap hall site and tennis courts	The Gap
TGA 04	Tooyal recreation ground	Tooyal
TGA 05	Kittegora school site	Tooyal
TGA 06	Concrete ruin	The Gap
TGA 07	Moreton Bay fig	The Gap
TRO 01	Bonna Vista	The Rock
TRO 02	Briscoe grave site [out of area]	The Rock
TRO 03	Railway gate	The Rock
TRO 04	Old Trunk Road	The Rock
URA 01	School site	Mundowey
URA 02	Kildare cottage	Pearson
URA 03	Old Calmsley	Pearson
URA 04	Wyadra grave site	Pearson
URA 05	Water tower	Uranquinty
URA 06	Uranquinty cemetery	Uranquinty
URA 07	Cenotaph	Uranquinty
URA 08	Liquid Explosives Store and Explosives Store	Uranquinty
URA 09	Uranquinty Reserve	Uranquinty
URA 10	St Patrick's Roman Catholic Church	Uranquinty
URA 11	Uranquinty Hotel	Uranquinty
URA 12	Uranquinty General Store [former]	Uranquinty
URA 13	Uranquinty General Store mail boxes	Uranquinty
URA 14	St Cuthbert's Church of England Church	Uranquinty
URA 15	Trinity Lutheran Church	Uranquinty
URA 16	O'Connor Street weatherboard cottage	Uranquinty
URA 17	Ganawarra, Pearson Street	Uranquinty
URA 18	Memorial Avenue, Pearson Street	Uranquinty
URA 19	Uranquinty Hall	Uranquinty
URA 20	Uranquinty silos	Uranquinty
URA 21	Uranquinty School	Uranquinty
URA 22	Wise grave	Uranquinty
YAR 01	Pomingalarna	Wagga Wagga
YAR 02	Yarragundry School [former]	Yarragundry
YAR 03	Cottage and pise outbuilding	Yarragundry

.

Name:

Tennis Courts

Reference No:

TAR 01

Address:

Old Hume Highway

Town/Place

Keajura

Suburb/Locality Tarcutta

Other Names

Current Heritage Listings

Related Places

Thematic Context

Sport

Site Type

Tennis

Property Details

Map Reference

Tarcutta 8427-3-N 588 903

Historical Background

The tennis courts are on the east side of the Old Hume Highway and are accessed via the 'Corona' property. Keajura School was located not far away, south of the Keajura Creek, a site which is now in the middle of the Hume Highway. Jonquils mark the site in Spring. The Keajura Provisional School was opened in 1888 and closed in 1895, being wrecked by a storm in 1896.

Description

Weatherboard pavilion, with steel portico windows. The courts are adjacent 'Corona' Homestead.

Statement of Significance

These tennis courts are a reminder of a recreational activity which was important in rural communities during the first half of the 20th century. Local significance.

Photograph/Plan



Sources of Information

Ray Davies, Tarcutta

Name:

St Columba's Presbyterian Church

Reference No: TAR 02

Address:

Argent Street

Town/Place

Tarcutta

Suburb/Locality Tarcutta

Other Names

Current Heritage Listings

Related Places

Thematic Context

Religion

Site Type

Church

Property Details

Lot 209

Map Reference

Tarcutta 8427-3-N

Historical Background

The building of the church was instigated by the Allision family, who arrived in Tarcutta in 1929, and by Mr S.S. Whitehead. In 1931 Mr Whitehead gave land for a church site and a contract for the building was given to Mr L. Beattie in February 1932. Mrs S.S. Whitehead laid the foundation stone. The Tarcutta Presbyterian Church was opened and dedicated in November 1932. In 1950 the church was dedicated to the memory of St Columba.


Description

Well proportioned small rural church. Cement rendered and scored to resemble ashlar. Buttresses divide the side elevations into bays and there ar three pointed arch windows to each side. Exposed rafters.

Statement of Significance

St Columba's is of historical and social significance to the Tarcutta community. Local significance.

Photograph/Plan



Sources of Information

Prepared by Peter Freeman Pty Ltd, Conservation Architects & Planners, Canberra, in association with Ms Sherry Morris, Historian, Wagga Wagga.

Name:

Inflammable Liquid Store

Reference No:

TAR 03

Address:

Bent Street, cnr Cynthia Street

Town/Place

Tarcutta

Suburb/Locality Tarcutta

Other Names

Current Heritage Listings

Related Places

Thematic Context

Commerce

Site Type

Miscellaneous

Property Details

Map Reference

Tarcutta 8427-3-N 671 957

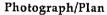
Historical Background

Description

Fibro cement, concrete block footings. Pole and sleeper loading tray.

Statement of Significance

Architectural and aesthetic value as a relatively intact example of mid 20th century store shed construction. Local significance.





Sources of Information

Name:

Tarcutta Public School

Reference No: TAR 04

Address:

Centenary Avenue

Town/Place

Tarcutta

Suburb/Locality Tarcutta

Other Names

Current Heritage Listings

Related Places

Thematic Context

Education

Site Type

School

Property Details

Map Reference

Tarcutta 8427-3-N 671 956

Historical Background

The Tarcutta School was established in 1873, and has occupied this site since 1953. Immediately after World War I on this site the Government provided a nurse and hospital. The nurse's duty was to treat newly settled soldier settler's war wounds and ailments.


Description

Long low weatherboard building with a central gable-ended projection with three windows and a circular louvred vent. Gable roof is clad with corrugated iron.

Statement of Significance

Social significance to the community of Tarcutta and district. Local significance.

Photograph/Plan



Sources of Information

Ray Davies Roger Belling

Name:

Corrugated iron cottage

Reference No:

TAR 05

Address:

Cynthia Street

Town/Place

Tarcutta

Suburb/Locality Tarcutta

Other Names

Current Heritage Listings

Related Places

Thematic Context

Townships

Site Type

House

Property Details

Lot 8 DP 758953

Map Reference

Tarcutta 8427-3-N 673 958

Historical Background

Description

CGI cottage, painted in mustard and red. Features include a four panel front door flanked by 12-pane windows, round timber verandah rafters, ogee guttering, sunhood and brick chimney.

Statement of Significance

Historical and aesthetic significance, and an indication of the diversity of housing construction materials evident in Tarcutta. Local significance.

Photograph/Plan



Sources of Information
Jill Morrow

Name:

Corrugated iron cottage

Address:

Cynthia Street

Town/Place

Tarcutta

Reference No: TAR 05

Suburb/Locality Tarcutta



North elevation

Name:

Slab cottage

Reference No:

TAR 06

Address:

Cynthia Street

Town/Place

Tarcutta

Suburb/Locality Tarcutta

Other Names

Current Heritage Listings

Related Places

Thematic Context

Townships

Site Type

House

Property Details

Lot 3 DP 758953

Map Reference

Tarcutta 8427-3-N 672 957

Historical Background

Description

Cream painted slab cottage, with a weatherboard addition to the south end. Weatherboard pediment at front and two 12 pane windows on either side of door. Timber footings.

Statement of Significance

Historical and aesthetic significance, and an indication of the diversity of housing construction materials evident in Tarcutta. Local significance.

Photograph/Plan



Sources of Information

Name:

Slab and timber shed

Reference No:

TAR 07

Address:

Cynthia Street, cnr Spring Street

Town/Place

Tarcutta

Suburb/Locality Tarcutta

Other Names

Current Heritage Listings

Related Places

Thematic Context

Site Type

Property Details

Lot 5 DP 758953

Map Reference

Tarcutta 8427-3-N 675 960

Historical Background

Description

Slab and timber shed, possibly 1861, at rear of cottage at south-east corner of Cynthia and Spring Streets, Tarcutta. Vertical slabs; the south elevation slabs have been removed to allow car accommodation.

Statement of Significance

Historical and aesthetic significance a a remnant timber slab outbuilding. Local significance.

Photograph/Plan



Sources of Information

Prepared by Peter Freeman Pty Ltd, Conservation Architects & Planners, Canberra, in association with Ms Sherry Morris, Historian, Wagga Wagga.

Name:

St Mark's Mate Memorial Church

Reference No: TAR 08

Address:

Gresham Street

Town/Place

Tarcutta

Suburb/Locality Tarcutta

Other Names

Current Heritage Listings

Related Places

Thematic Context

Religion

Site Type

Church

Property Details

Map Reference

Tarcutta 8427-3-N 671 962

Historical Background

Consecrated 15 November 1902. Memorial tablet reads that the church was 'given' by Maria Mate and her sister Annie Thompson in memory of their parents Thomas Hodges and Maria Mate. Located in an area where the initial development of Tarcutta was located. Around 1890 there was a Union Church in Hay Street. When St Mark's was built it was given to the Presbyterians and during the 1930s moved to a location between Wagga Wagga and Albury.

Description

Church of bonded brick construction with painted roughcast panels. Gabled, timber framed porch. Paired round-headed windows with simple leadlighting. There is a group of three round-headed windows to the east wall. Cypress pine ceiling.

Statement of Significance

Historical, social and aesthetic significance and a fine example of a rural church building and associated cemetery. State significance.

Photograph/Plan



Sources of Information

Mr Ray Davies NTA [NSW] Listing [prepared by Jill Morrow]

Name:

St Mark's Mate Memorial Church graves

Reference No: TAR 09

Address:

Gresham Street

Town/Place

Tarcutta

Suburb/Locality Tarcutta

Other Names

Current Heritage Listings

Related Places

Thematic Context

Death

Site Type

Cemetery

Property Details

Map Reference

Tarcutta 8427-3-N 672 962

Historical Background

The reserve for the cemetery and church was set aside in 1875 and Maria Mate was buried here in 1876. Julia Baasen was the wife of Berry Baasen, a Norwegian also known as 'Jacky Johnston'. Her grave features its original finely detailed timber surround. Because the burials are located to the east and north of the church there is little order in the cemetery layout.

Description

Cemetery in the adjoining paddock to St Mark's. On the north side of the church are graves for Julia Baasen [1896 and James Waldron [1885]. To the south-east side of the church are commemorated George B.A. Podmore [1989], Maria Mate [1876], Thomas Mate [1894 buried Waverly] and William Henry Mate [1927], and children Donald McGregor [1884] and Emily McGregor [1884].

Statement of Significance

Historical, social and aesthetic significance and a fine example of a rural church building and associated cemetery. State significance.

Photograph/Plan



Sources of Information

Jill Morrow Ray Dvies Ted Brown

Name:

St Mark's Mate Memorial Church graves

Reference No:

TAR 09


Address:

Town/Place


Gresham Street

Tarcutta

Suburb/Locality Tarcutta



The grave of Julia Baassen with its original timber surround.



Other graves/monuments in the cemetery.



Name:

Tarcutta Cemetery

Reference No: TAR 10

Address:

Gresham Street [north end]

Town/Place

Tarcutta

Suburb/Locality Tarcutta

Other Names

Current Heritage Listings

Related Places

Thematic Context

Death

Site Type

Cemetery

Property Details

Map Reference

Tarcutta 8427-3-N 673 966

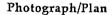
Historical Background


Description

A substantial cemetery reserve.

Statement of Significance

Social significance to the community of Tarcutta and district. Local significance.





Sources of Information
Ray Davies

Name:

Tarcutta School Residence

Reference No:

TAR 11

Address:

Gresham Street [south end]

Town/Place

Tarcutta

Suburb/Locality Tarcutta

Other Names

Current Heritage Listings

Related Places

Thematic Context

Education

Site Type

School residence

Property Details

Map Reference

Tarcutta 8427-3-N 668 961

Historical Background

Built by Charles Hardy, a prominent Wagga Wagga district builder, in 1884. Similar in design to the police station

Description

Victorian Georgian brick residence overlooking Tarcutta Oval. House has two chimneys, CGI roof and verandah. Twelve pane windows to front, with stone sills and timber reveals. There is a modern addition to the rear. Set in the western top part of town, which seems to be the oldest part by number of rubble mounds. Previous school and residence. Evidence of significant building alterations on western elevation and site.

Statement of Significance

Historical and social significance to the community of Tarcutta and district.

Photograph/Plan



Sources of Information

Ray Davies, Tarcutta Ted Brown

Name:

Hambledon Homestead

Reference No:

TAR 12 D

Address:

Hume Highway

Town/Place Tarcutta

Suburb/Locality Tarcutta

Other Names Related Places Current Heritage Listings

AHC [RNE] Reg. NSW SHI 00351

Thematic Context

Pastoralism

Site Type

Homestead [former]

Property Details

Lot 37 DP 757255 Parish Umutbee County Wynyard

Map Reference

Tarcutta 8427-3-N 663 953

Historical Background

Hambledon Homestead was one of the earliest buildings in this part of the State. It was originally Umutbee Station, established by Thomas Mate when he began grazing sheep here in 1837. Mate's homestead was halfway between Sydney and Melbourne and he opened a store and inn at the homestead and catered to passing travellers. In 1849 he established the Tarcutta Post Office in the building; the settlement of Tarcutta grew up around Mate's homestead. The homestead burnt down in recent years but the outbuildings remain.

Description

The building was constructed of vertical slabs and was U-shaped; the northern wing dated from the 1837 period.

Statement of Significance

Hambledon was one of the earliest buildings in the eastern Riverina and was the first inn, store and Post Office on the Gundagai-Albury road. It had a close association with the early development of the area and with travel between Sydney and Melbourne during several decades of the Colonial period. State significance

Photograph/Plan



Sources of Information

Australian Heritage Commission Campbell Hawthorn

Hambledon Homestead in 1978. Jill Morrow photograph

Name:

Hambledon outbuildings

Reference No:

TAR 13

Address:

Hume Highway

Town/Place

Tarcutta

Suburb/Locality Tarcutta

Other Names Related Places **Current Heritage Listings**

AHC [RNE] Reg. NSW SHI 00351

Thematic Context

Pastoralism

Site Type

Homestead complex [former]

Property Details

Lot 37 DP 757255 Parish Umutbee County Wynyard

Map Reference

Tarcutta 8427-3-N 663 953

Historical Background

Hambledon Homestead was one of the earliest buildings in this part of the State. It was originally Tarcutta Station, established by Thomas Mate when he began grazing sheep here in 1837. Mate's homestead was halfway between Sydney and Melbourne and he opened a store and inn at the homestead and catered to passing travellers. In 1849 he established the Tarcutta Post Office in the building; the settlement of Tarcutta grew up around Mate's homestead. The homestead burnt down in recent years but the outbuildings remain.

Description

The property retains an early brick cottage [possibly the former detached kitchen as has large bread oven], constructed with bricks and mortar prepared on site [pictured below] and various other outbuildings including stables and a washhouse behind the cottage. There is a large Roman Cypress, a well and the remains of an earlier stone washhouse

Statement of Significance

Hambledon was one of the earliest buildings in the eastern Riverina and was the first inn, store and post office on the Gundagai-Albury road. It had a close association with the early development of the area and with travel between Sydney and Melbourne during several decades of the Colonial period. Local significance

Photograph/Plan



Sources of Information

Australian Heritage Commission Campbell Hawthorn

Name:

Hambledon outbuildings

Reference No: TAR 13


Address:

Town/Place

Hume Highway

Tarcutta

Suburb/Locality Tarcutta



Hambledon stable building



Hambledon, Roman cypress.



Hambledon, remains of stone washhouse.

Name:

Tarcutta Inn [former]

Reference No:

TAR 14

Address:

Hume Highway

Town/Place

Tarcutta

Suburb/Locality Tarcutta

Other Names

Horse & Jockey Inn

Current Heritage Listings

Related Places

NTA [NSW]

Thematic Context

Commerce

WWCC Draft Rural DCP 1988

Site Type

Hotel

Property Details

Map Reference

Tarcutta 8427-3-N 663 954

Historical Background

This property was part of Thomas Mate's Umutbee run. The inn building was built for Mate by Mr John Smith [later of Kyeamba] in 1836 and a licence was granted in 1839. The complex consisted of a blacksmith's shop to the rear, a store and telegraph office. It was a Cobb & Co. staging post. Mate sold the inn in 1877 after the death of his wife and there were a succession of owners. The former inn is situated on the south bank of the Keajura Creek and is therefore vulnerable to flooding.

Description

A Colonial Georgian brick building with a series of 12-pane sash windows and solid doors. There are brick chimneys at either ends. The corrugated iron clad roof is hipped and there is a timber post supported encircling verandah. The shingles are extant under the iron. There were originally three doors along the front and one at each end onto the verandah. Some are now changed to windows. There is a cellar underneath and the original flagstones tot he front verandah. Internally converted to commercial catering capability.

Statement of Significance

Historical, aesthetic and social significance as a the earliest commercial building extant in Tarcutta and a fine example of an early inn in the vernacular building style. State significance.

Photograph/Plan



Sources of Information

Tarcutta School Centenary, 1973 NTA [NSW] listing [prepared by Jill Morrow], 1981

Name:

Tarcutta Railway Station complex

Reference No: TAR 15

Address:

Hume Highway

Town/Place

Tarcutta

Suburb/Locality Tarcutta

Other Names

Current Heritage Listings

Related Places

Thematic Context

Transport

Site Type

Railway

Property Details

Map Reference

Tarcutta 8427-3-N 653 942

Historical Background

In 1884 the idea of a railway line connecting Wagga Wagga with Tumbarumba was first mooted. Railway planners were sceptical as to its profitability as carriage by bullock dray was cheaper than by rail. Interest in the proposed line was revived in 1910. The line was opened for traffic as far as Humula on 14 May 1917. With a break for the war and after three years of construction the line to Tumbarumba was completed by May 1921. Passenger and freight traffic was discontinued during 1974. The line closed in 1987.


Description

Disused Wagga Wagga-Tumbarumba Railway Line. The complex comprises: the Comatawa Railway Station, which is in a dilapidated state, weatherboard with a corrugated iron roof; an ablution block with wooden louvres, corrugated iron walls and roof; etc. The complex is situated on the Comatawa Creek-Humula road junction; to the east of the present Hume Highway. It is an intriguing and evocative complex. Located south of Tarcutta.

Statement of Significance

Railway sites such as this have historical and social significance as important reminders of the role that the railway played in providing isolated rural areas with ready access to markets and services. Local significance.

Photograph/Plan



Sources of Information

A History of Ladysmith and District, Ladysmith Centenary Committee, 1981 Mrs Lou Smith Mr Ray Davies

Name:

Tarcutta Railway complex

Reference No:

TAR 15

Address:

Hume Highway

Town/Place Tarcutta

Suburb/Locality Tarcutta


Tarcutta Railway Station complex, rear of station



Remnant points, the surrounding structure has fallen down.



Ablution block.



Name:

Tarcutta Railway Station complex former shop

Reference No: TAR 16

Address:

Hume Highway

Town/Place

Tarcutta

Suburb/Locality Tarcutta

Other Names

Current Heritage Listings

Related Places

Thematic Context

Commerce

Site Type

Shop

Property Details

Map Reference

Tarcutta 8427-3-N 653 942

Historical Background

The railway line from Wagga Wagga to Tumbarumba via Tarcutta was opened for traffic as far as Humula on 14 May 1917. Passenger and freight traffic was discontinued during 1974. The line closed in 1987. This was he Comatawa Store in the early 1920s. When the railway went through there was a push to move the village nearer the railway station but Tarcutta residents preferred to stay on the creek. There was also a railway fettler's cottage nearby. The former shop has for many years been used for woolshed purposes.

Description

An ochre-painted timber shop, now modified for woolshed use.

Statement of Significance

Historical and aesthetic significance to the local community as a remnant of the railway era and a a remnant of an early timber shopfront. Local significance.

Photograph/Plan



Sources of Information

A History of Ladysmith and District, Ladysmith Centenary Committee, 1981 Mrs Lou Smith Mr Ray Davies Mr Roger Belling

Name:

Tarcutta House

Reference No:

TAR 17

Address:

Hume Highway, cnr Humula Road

Town/Place

Tarcutta

Suburb/Locality Tarcutta

Other Names

Current Heritage Listings

Related Places

Thematic Context

Pastoralism

Site Type

Homestead complex

Property Details

Map Reference

Tarcutta 8427-3-N 655 944

Historical Background

Built 1880-1883 for Alfred Mate, a son of T.H. Mate, but believed to have been lived in by T.H. Mate's youngest son William. Alfred Mate had married a Miss Podmore, a publican's daughter, and there is said to have been some conflict over this within the Mate family. The house was possibly used as a rectory for a period prior to 1923 and as a temporary hospital prior to 1933. The property was purchased and occupied by Owen Lloyd Jones [who married a daughter of Alfred Mate] during the 1930s and sold in 1980. The orientation of this house has been changed due to the creek [and road] being redirected during the 1940s to prevent frequent flooding of the Hume Highway.

Description

A substantial red brick residence with a symmetrical front. There is a timber post supported return verandah to the front elevation with a feature gable over the entrance. The building was constructed in three stages. The building has been sensitively restored.

Statement of Significance

Historical and aesthetic significance as one of a number of substantial residences constructed by members of hte Mate family. Local significance.

Photograph/Plan



Sources of Information

Tarcutta School Centenary, 1973 NTA [NSW] listing [prepared by Jill Morrow], 1983 Keith Swan, History of Wagga Wagga, 1970 Tony Craig

Name:

Tarcutta House

Reference No:

TAR 17

Address:

Hume Highway, cnr Humula Road

Town/Place

Tarcutta


Suburb/Locality Tarcutta



Tarcutta House, west elevation, the timber la



Tarcutta House, SE corner of the house. The original section of the building, it is not know the timber lattice verandah trim on this sec



Tarcutta House, Humula Road frontage.

Name:

Elizabeth Nugent grave on 'College Creek'

Reference No:

TAR 18

Address:

Humula Road

Town/Place

Tarcutta

Suburb/Locality Tarcutta

Other Names

Current Heritage Listings

Related Places

Thematic Context

Death

Site Type

Burial site

Property Details

Map Reference

Yaven Creek 8427-2-N 699 886

Historical Background

Elizabeth Nugent died in 1864, aged 74 years. She allegedly migrated to Australia with her husband, children, and brother-in-law and family. On arrival her husband went missing so she settled here amongst her husband's family. The Nugent, Tresilian and Murraguldrie families settled the area at the same time, coming up from the coast in bullock drays. Elizabeth Nugent's cottage was approximately 50 meters east of the grave. It was slab and stone and burnt down in 1939 bushfires and all that remains is a pile of stone. Jim Schofield remembers irises flowering each Spring until the early 1950s at the cottage site.


Description

A broken stone headstone reads 'Died/J 20 1864/Elizabeth Nugent/aged 74 years'. Another square stone, set into cement, reads 'Elizabeth Nugent/Born 1790/Died 20.10.1864/aged 74 years RIP'. [Note the discrepancy in the dates.] The whole is surrounded by lumps of granite and other rocks. A cottonwood polar grows below the grave site on the side of the Umbango Creek.

Statement of Significance

Historical significance as an early lone grave site of one of the district's pioneer families. Local significance.

Photograph/Plan



Sources of Information

Jocelyn Kershaw, College Creek Jim Schofield

Name:

Toonga Homestead

Reference No:

TAR 19

Address:

Lower Tarcutta Road

Town/Place

Tarcutta

Suburb/Locality Tarcutta

Other Names

Current Heritage Listings

WWCC Draft Rural DCP 1988

Related Places

NTA [NSW]

Thematic Context

Pastoralism

Site Type

Station complex

Property Details

Map Reference

Mount Adrah 8427-1-S 686 995

Historical Background

Built 1895 for Alfred Mate, a son of T.H. Mate, by Charles Hardy. It was one of the last dwellings built by the Mate family. Alfred Mate let the property run down after the death of his son in World War I and in 1918 the house and 5,500 acres was purchased by William Browne and Frank Parramore. Frank Parramore died at Toonga on 3 August 1940. The property was later broken up for dairy farms and fat lamb properties. Jack Parramore owned the property until his death in 1980. Later owned by Frasers and currently McDonalds.

Description

Substantial Federation era residence of Flemish bond face brick [fired on site] and retaining many original features. Internal painting was recently undertaken, to match paint scrapes of original colours. There are 7 bedrooms and numerous marble/timber fireplaces throughout. Surrounding verandah are paved with diamond shaped terracotta tiles. Decorative timber bargeboards and fretwork to the gable ends and timber verandahs with decorative timber brackets. Pebble and dash chimney detailing. Maid's quarters, double dunny, cellar. Large lake to rear.

Statement of Significance

Historical and aesthetic significance as a fine example of a substantial homestead complex constructed by a member of the Mate family. In near original condition and well maintained. State significance,

Photograph/Plan



Sources of Information

Tarcutta School Centenary, 1973 Norm & Jill McDonald Ray Davies Daily Advertiser, 21 October 1995 and 26 February 1993

Name:

Toonga Homestead

Address:

Lower Tarcutta Road

Town/Place


Tarcutta

Reference No: TAR 19

Suburb/Locality Tarcutta







Name:

Toonga shearers' quarters

Reference No: TAR 20

Address:

Lower Tarcutta Road

Town/Place

Tarcutta

Suburb/Locality Tarcutta

Other Names

Current Heritage Listings

Related Places

Thematic Context

Pastoralism

Site Type

Shearers' Quarters

Property Details

Map Reference

Coreinbob 8427-4-S 672 998

Historical Background

Built during the Parramore ownership of the property, c1950.

Description


Situated approximately 2 km west of the Toonga homestead, over a range of hills. The shearers' quarters are of corrugated iron with an iron chimney.

Statement of Significance

An aesthetically pleasing example of mid twentieth century functional design for rural buildings. Local significance.

Photograph/Plan

Sources of Information
Norm & Jill McDonald



Name:

Toonga shearers' quarters

Address:

Lower Tarcutta Road

Town/Place

Tarcutta

Reference No:

TAR 20

Suburb/Locality Tarcutta



Iron chimney and timber tankstand.

Name:

Wynyard woolshed

Reference No:

TAR 21

Address:

Lower Tarcutta Road

Town/Place

Tarcutta

Suburb/Locality Tarcutta

Other Names

Current Heritage Listings

Related Places

Thematic Context

Pastoralism

Site Type

Woolshed

Property Details

Map Reference

Mount Adrah 8427-1-S 692 001

Historical Background

The 1905 bushfires destroyed a very large shearing shed on this property, which was later replaced by this shed.

Description

A dark red painted weatherboard clad woolshed, in good condition, with four 4-pane timber windows evenly spaced to the southern elevation and no windows to the north. The gable roof is clad with corrugated iron.

Statement of Significance

An interesting example of a weatherboard shearing shed, in very good condition. Local significance.

Photograph/Plan



Sources of Information Norm McDonald

Name:

Chinese clearing site

Reference No: TAR 22

Address:

Mates Gully Road

Town/Place

Tarcutta

Suburb/Locality Tarcutta

Other Names

Current Heritage Listings

Related Places

Thematic Context

Ethnic Influences

Site Type

Cultural Landscape

Property Details

Portion 260

Map Reference

Tarcutta 8427-3-N 641 960

Historical Background

Much of this land was cleared by the Chinese, who cut the stumps off at hip height.

Description

The eastern side of Mates Gully Road has many eucalypt stumps remaining. This photo is taken on Jackson's block which has a Roman pine, a small wooden log bridge, two large stands of pseudoacacia and a pile of stone rubble. According to Trevor Burnett a cottage here was flattened up to 20 years ago.

Statement of Significance

Historical significance as a tangible reminder of the presence of the Chinese in the area many years ago. Local significance.

Photograph/Plan



Sources of Information Trevor Burnett, Tarcutta

Name:

Edwards Siding, bridge and abandoned railway line

Reference No: TAR 23

Address:

Mates Gully Road

Town/Place

Tarcutta

Suburb/Locality Tarcutta

Other Names

Current Heritage Listings

Related Places

Thematic Context

Transport

Site Type

Railway

Property Details

Map Reference

Tarcutta 8427-3-N 644 954 [siding] 615 997 [bridge]

Historical Background

The idea of a railway line connecting Wagga Wagga with Tumbarumba was first mooted in 1884. Railway planners were sceptical as to its profitability as carriage by bullock dray was cheaper than by rail. Interest in the proposed line was revived in 1910. The line was opened for traffic as far as Humula on 14 May 1917. With a break for the war and after three years of construction the line to Tumbarumba was completed by May 1921. Passenger and freight traffic was discontinued during 1974. The line closed in 1987.

Description

Timber remains of a platform only. The siding was used to collect milk and cream in tin cans from the surrounding dairy farms. Dairying was once the chief farming practise in the Mates Gully Road area. The bridge is a five pylon viaduct railway bridge on concrete piers to the western side of Mates Gully Road. There is likely to be much of this abandoned railway line extant, this section is easily accessed from Mates Gully Road. A line join is dated 1913.

Statement of Significance

Railway sites such as this have historical and social significance as important reminders of the role that the railway played in providing isolated rural areas with ready access to markets and services. Local significance.

Photograph/Plan



Sources of Information

A History of Ladysmith and District, Ladysmith Centenary Committee, 1981 Monica Burnett

Name:

Edwards Siding, bridge and abandoned railway line

Reference No: TA

TAR 23


Address:

Mates Gully Road

Suburb/Locality Tarcutta

Town/Place

Tarcutta



Wagga Wagga to Tumbarumba, railway bridge and abandoned railway line.





Name:

Split log fence

Reference No:

TAR 24

Address:

Mates Gully Road

Town/Place

Tarcutta

Suburb/Locality Tarcutta

Other Names

Current Heritage Listings

Related Places

Thematic Context

Pastoralism

Site Type

Fence

Property Details

Portion 49 Coreinbob

Map Reference

Tarcutta 8427-3-N 621 988

Historical Background

This is the road boundary fence to Portion 49 Coreinbob, on the eastern side of Mates Gully Road.


Description

A fence utilising hand split hardwood posts, originally threaded with plain wire; barbed wire and netting were added later.

Statement of Significance

An interesting remnant of an earlier form of fencing, now superseded by modern materials and techniques such as concrete posts and becoming increasingly rare. Local significance.

Photograph/Plan



Name:

Tennis courts, Breaden Sportsground

Reference No: TAR 25

Address:

Sydney Road [off]

Town/Place

Tarcutta

Suburb/Locality Tarcutta

Other Names

Current Heritage Listings

Related Places

Thematic Context

Sport

Site Type

Tennis

Property Details

Map Reference

Tarcutta 8427-3-N 589 903

Historical Background

Tennis became popular in the district during the 1920s. Tony Roche is a famous product of Tarcutta. His father ran Country Meats butchers shop on the west side of Sydney Road.

Description

This tennis court is situated below the old school residence. There is a weatherboard pavilion with louvres on one side and plywood panels on another side.

Statement of Significance

Social significance to the Tarcutta community. Local significance.

Photograph/Plan



Sources of Information
Tarcutta School Centenary, 1973

Name:

Corrugated iron shop [former]

Reference No:

TAR 26

Address:

Sydney Street

Town/Place

Tarcutta

Suburb/Locality Tarcutta

Other Names

Current Heritage Listings

Related Places

Thematic Context

Commerce

Site Type

Shop

Property Details

Map Reference

Tarcutta 8427-3-N

Historical Background

Description

Simple early wayside stall [later cottage] with corrugated iron walls and corrugated iron roof and verandahs east and west. There are hinged corrugated iron openings in the west and north walls.

Statement of Significance

Social and historical significance to the community of Tarcutta. Local significance.

Photograph/Plan



Sources of Information

Jill Morrow Ray Davies Ted Brown

Name:

Country Meats

Reference No: TAR 27

Address:

Sydney Street

Town/Place

Tarcutta

Suburb/Locality Tarcutta

Other Names

Current Heritage Listings

Related Places

Thematic Context

Commerce

Site Type

Shop

Property Details

Map Reference

Tarcutta 8427-3-N 673 962

Historical Background

Business was formerly run by intenational Australian Tennis Star Tony Roche's father.

Description

Art deco style brick building with concrete wash facade incorporating two shop windows and two doors. There is a verandah to the front elevation. Weatherboard to rear.

Statement of Significance

Aesthetic value as an important element of the streetscape of the main street of Tarcutta. Local significance.

Photograph/Plan



Sources of Information

Ray Davies Ted Brown

Name:

CWA Hall

Reference No: TAR 28

Address:

Sydney Street

Town/Place

Tarcutta

Suburb/Locality Tarcutta

Other Names

Current Heritage Listings

Related Places

Thematic Context

Social institutions

Site Type

CWA

Property Details

Map Reference

Tarcutta 8427-3-N 672 959

Historical Background

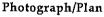
In 1884 this was the site of Mr Andrew Ingram's general store, the first in Tarcutta. In 1932 the CWA was formed by Mrs Arthur Belling and Mrs Hammond. Meetings were initially held in the Memorial Hall and a library was formed. In 1946 the CWA purchased this land from Mr A.A. O'Brien and the building was constructed in 1954/55 Trees of remembrance have been planted in the grounds for past members.

Description

Weatherboard dado and fibro cement building. Sash windows, corrugated iron roof.

Statement of Significance

Social significance to the community of Tarcutta and district. Local significance.





Sources of Information

Tarcutta School Centenary, 1973

Name:

Former Post Office

Reference No: TAR 29

Address:

Sydney Street

Town/Place

Tarcutta

Suburb/Locality Tarcutta

Other Names

Current Heritage Listings

Related Places

Thematic Context

Communications

Site Type

Post

Property Details

Map Reference

Tarcutta 8427-3-N 668 958

Historical Background

A post office opened in Tarcutta in 1849 with Thomas Hodges Mate as postmaster. In 1881 both Post Office and Telegraph were housed in the hotel. This building was constructed in 1886 and with alterations served as post office until postal services were moved next door to the Tarcutta General Store [post 1973].

Description

The former Post Office is a weatherboard building with galvanised iron roof and twelve-pane sash windows. There is a verandah to the front elevation, under the main roof line. Both front doors are obstructed by signage panels.

Statement of Significance

Historical and social significance to the community of Tarcutta and district. Local significance.

Photograph/Plan



Sources of Information

Tarcutta School Centenary, 1973 Ted Brown

Name:

House and former store

Reference No: T

TAR 30

Address:

Sydney Street

Town/Place

Tarcutta

Suburb/Locality Tarcutta

Other Names

Current Heritage Listings

Related Places

Thematic Context

Townships

Site Type

House

Property Details

Map Reference

Tarcutta 8421-3-N

Historical Background

Built in the 1930-40s by Mr Beattie, a relation of Dame Mary Gilmore. He also built the nearby Sydney Road slab house and the Memorial Hall and shops of concrete construction. Some others of his buildings have already been demolished.

Description

Slab house with galvanised iron hip roof and bullnose verandah. The front door has sidelights and transom, and is flanked by French doors. The slab technique is now rare in urban areas. Most probably constructed using cypress pine. There is a timber weatherboard extension with a front display window and entrance door.

Statement of Significance

Historical significance as a rare example of the timber slab construction within during the 20th century and an example of the diversity of residential building construction found in Tarcutta. State significance

Photograph/Plan



Sources of Information

Ray Davies Jill Morrow Ted Brown Lou Smith

Name:

House and former store

Reference No:

TAR 30


Address:

Sydney Street

Town/Place

Tarcutta

Suburb/Locality Tarcutta



Detail of slab construction, side elevation.

Name:

Police Station

Reference No:

TAR 31

Address:

Sydney Street

Town/Place

Tarcutta

Suburb/Locality Tarcutta

Other Names

Current Heritage Listings

Related Places

Thematic Context

Law and order

Site Type

Police

Property Details

Map Reference

Tarcutta 8427-3-N 669 957

Historical Background

Believed to have been built by Charles Hardy, a prominent Wagga Wagga builder during the 1890s. Similar to school residence.

Description

Red brick building with many later additions, including the unsympathetic enclosing of the front verandah.

Statement of Significance

Social significance to the community of Tarcutta and district. Local significance.





Sources of Information Ray Davies

Name:

Slab house

Reference No:

TAR 32

Address:

Sydney Street

Town/Place

Tarcutta

Suburb/Locality Tarcutta

Other Names

Current Heritage Listings

Related Places

Thematic Context

Townships

Site Type

House

Property Details

Map Reference

Tarcutta 8427-3-N

Historical Background

Built in the 1930-40s by Mr Beattie, a relation of Dame Mary Gilmore. He also built the nearby Sydney Road slab house and the Memorial Hall and shops of concrete construction. Some others of his buildings have already been demolished.


Description

Slab house with galvanised iron hipped roof and bullnose verandah and three brick chimneys on the north elevation. Weatherboards conceal the footings. New aluminium windows and new front door.

Statement of Significance

Historical significance as a rare example of the timber slab construction within during the 20th century and an example of the diversity of residential building construction found in Tarcutta. Local significance.

Photograph/Plan



Sources of Information

Ray Davies

Name:

St Francis Xavier Roman Catholic Church

Reference No: TAR 33

Address:

Sydney Street

Town/Place

Tarcutta

Suburb/Locality Tarcutta

Other Names

Current Heritage Listings

Related Places

Thematic Context

Religion

Site Type

Church

Property Details

Map Reference

Tarcutta 8427-3-N 672 959

Historical Background

The land for this church was donated by John Archer many years before the building was constructed. Date of construction unknown.

Description

Weatherboard church with three timber lancet windows on either side. Corrugated galvanised iron roof and decorative timber bargeboards. There is a porch to the front elevation and an addition to the north side at the rear.

Statement of Significance

Social significance to the Roman Catholic community of Tarcutta and district. Local significance.

Photograph/Plan



Sources of Information
Tarcutta School Centenary, 1973

Name:

Tarcutta Hotel

Reference No: TAR 34

Address:

Sydney Street

Town/Place

Tarcutta

Suburb/Locality Tarcutta

Other Names

Current Heritage Listings

Related Places

Thematic Context

Commerce

Site Type

Hotel

Property Details

Map Reference

Tarcutta 8427-3-N 667 957

Historical Background

Built c1940-1950

Description

Art Deco style two storey hotel, with the beer garden to the rear overlooking the Breaden oval. There is a recessed balcony over the central entrance and Art Deco lettering.

Statement of Significance

Social and historical significance and an important element in the main street of Tarcutta. Local significance.

Photograph/Plan



Name:

Tarcutta Memorial Hall

Reference No:

TAR 35

Address:

Sydney Street

Town/Place

Tarcutta

Suburb/Locality Tarcutta

Other Names

Current Heritage Listings

Related Places

Thematic Context

Events

Site Type

Memorial hall

Property Details

Map Reference

Tarcutta 8427-3-N 669 958

Historical Background

Before the present hall was built there was one in Cynthia Street. When some money had been raised to build the Memorial Hall, the iron and flooring were bought and this temporary hall was built with the material. It was called the 'Iron Hall'. This hall was built of concrete construction by Mr Beattie in 1928.


Description

Stuccoed cement front elevation to building; new corrugated galvanised iron roof. High louvred windows to south elevation. The front elevation is symmetrical, with two windows and two marble honour rolls, all with matching window hoods, a decorative element repeated over the entrance door.

Statement of Significance

Historical and social significance to the community of Tarcutta and district, and an important element in the main street of Tarcutta. Local significance.

Photograph/Plan



Sources of Information
Tarcutta School Centenary, 1973

Name:

Tarcutta Store

Reference No: TAR 36

Address:

Sydney Street

Town/Place

Tarcutta

Suburb/Locality Tarcutta

Other Names

Mackie Bros Merchants

Current Heritage Listings

Related Places

Thematic Context

Commerce

Site Type

Store

Property Details

Map Reference

Tarcutta 8427-3-N 669 958

Historical Background

Mackie Brothers established their business in 1911, and built this building in 1926.

Description

Federation free classical style brick building with six timber louvred rectangular windows on each side and a verandah to the front elevation. Historical signage painted over on the front.

Statement of Significance

Historical and social significance to the Tarcutta township and a popular stopping place for the truckies using the Hume Highway. The building is an important element in the streetscape of Tarcutta. Local significance.

Photograph/Plan

Sources of Information
Tarcutta School Centenary, 1973



Name:

Timber store

Reference No:

TAR 37

Address:

Sydney Street

Town/Place

Tarcutta

Suburb/Locality Tarcutta

Other Names

Kirks General Store

Current Heritage Listings

Related Places

Thematic Context

Commerce

Site Type

Store

Property Details

Map Reference

Tarcutta 8427-3-N 672 958

Historical Background

This was Bill Breaden's bicycle shop late 20th century. Mr Breaden was very involved in sport in the town [the oval is named after him] and also drove the school bus. Bus was parked in open shed area to the south of store.

Description

A gable-fronted shopfront, facing onto Tarcutta's main street [east side of Sydney Road]. Timber post supported verandah to front elevation.

Statement of Significance

Social significance to the community of Tarcutta. Local significance.

Photograph/Plan

Sources of Information Ted Brown



Name:

Truckies Memorial

Reference No: T.

TAR 38

Address:

Sydney Street

Town/Place

Tarcutta

Suburb/Locality Tarcutta

Other Names

Current Heritage Listings

Related Places

Thematic Context

Transport

Site Type

Memorial

Property Details

Map Reference

Tarcutta 8427-3-N 670 957

Historical Background

Erected during the 1990s


Description

This memorial commemorates all the truckies who have died in road accidents throughout Australia. Located to the corner of the park in the main thoroughfare. Comprises series of engraved black marble panels placed on a curving brick wall.

Statement of Significance

Social significance to the trucking community. National significance.

Photograph/Plan



Name:

Commercial building

Reference No: TAR 39

Address:

Sydney Street, cnr Hay Street

Town/Place

Tarcutta

Suburb/Locality Tarcutta

Other Names

Commercial Banking Co. of Sydney

Current Heritage Listings

Related Places

Thematic Context

Commerce

Site Type

Banking

Property Details

Map Reference

Tarcutta 8427-3-N 672 960

Historical Background

The Commercial Banking Company of Sydney Ltd first established its branch in Tarcutta in October 1911, on the site presently occupied by the Mobil Service Station. The branch closed in 1914 but reopened in 1923 and this building was erected in 1926. The branch closed in 1974.

Description

Federation style stuccoed brick and timber building with a gable fronted shop facing the Sydney Street and an attached residence with lattice-enclosed verandah fronting Hay Street.

Statement of Significance

Historical and social significance to the community of Tarcutta and district. Local significance.

Photograph/Plan

Sources of Information
Tarcutta School Centenary, 1973



Name:

Brooklyn woolshed

Reference No: TAR 40

Address:

Toonga Settlement Road, cnr Hume Highway

Town/Place

Tarcutta

Suburb/Locality Tarcutta

Other Names

Current Heritage Listings

Related Places

Thematic Context

Pastoralism

Site Type

Woolshed

Property Details

Map Reference

Mount Adrah 8427-1-S 693 993

Historical Background

This is the original Toonga Station woolshed.

Description

Situated on a high bank above the Hume Highway. The western elevation is of slab construction, the other three elevations are corrugated iron. The building sits on log stumps. The roof is of corrugated iron.

Statement of Significance

The woolshed is important for its association with the formerly extensive Toonga Station, and is a landmark to travellers along the Hume Highway. Local significance.

Photograph/Plan



Sources of Information

Prepared by Peter Freeman Pty Ltd, Conservation Architects & Planners, Canberra, in association with Ms Sherry Morris, Historian, Wagga Wagga.

Name:

Umbango Siding

Reference No: TAR 41

Address:

Nugents Road

Town/Place

Umbango

Suburb/Locality Tarcutta

Other Names

Current Heritage Listings

Related Places

Thematic Context

Transport

Site Type

Railway

Property Details

Map Reference

Oberne 8427-2-S 696 841

Historical Background

The idea of a railway line connecting Wagga Wagga with Tumbarumba was first mooted in 1884. Railway planners were sceptical as to its profitability as carriage by bullock dray was cheaper than by rail. Interest in the proposed line was revived in 1910. The line was opened for traffic as far as Humula on 14 May 1917. With a break for the war and after three years of construction the line to Tumbarumba was completed by May 1921. Passenger and freight traffic was discontinued during 1974. The line closed in 1987.


Description

The visible remains of the siding are concrete piers and a bank of earth. A fence line 10 metres from the concrete piers, on the road side, has the remains of a railway gate hanging on hinges from a gate post.

Statement of Significance

Railway sites such as this have historical and social significance as important reminders of the role that the railway played in providing isolated rural areas with ready access to markets and services. Local significance.

Photograph/Plan



Sources of Information

Fred Smith Roger Belling Jim Schofield

Name:

Cottee recreation reserve

Reference No:

TGA 01

Address:

Cottee Road and Warren Church Road

Town/Place

Cottee

Suburb/Locality The Gap

Other Names

Current Heritage Listings

Related Places

Thematic Context

Sport

Site Type

Recreation reserve

Property Details

Map Reference

Coolamon 8328-S 104 314

Historical Background

Description

This recreation reserve is now covered with pine regrowth. There is a concrete cricket pitch and the ruins of a refreshment booth and two dunnies.

Statement of Significance

The site is of historical and social significance as a former focus for community leisure and sport activities. Local significance.

Photograph/Plan



Sources of Information

Prepared by Peter Freeman Pty Ltd, Conservation Architects & Planners, Canberra, in association with Ms Sherry Morris, Historian, Wagga Wagga.

Name:

Flowerdale School

Reference No:

TGA 02

Address:

Flowerdale Road

Town/Place

Flowerdale

Suburb/Locality The Gap

Other Names

Current Heritage Listings

Related Places

Thematic Context

Education

Site Type

School

Property Details

Map Reference

Coolamon 8328-S 251 318

Historical Background

Description

This timber school building is typical of the rural school buildings constructed c1920s. It has three large 12-pane windows to the south elevation and a sheltered entrance to the north elevation. The school lettering can be discerned high up on the eastern elevation and there are two remnant water tanks and a further remnant tankstand.

Statement of Significance

Unused former schools such as this are poignant reminders of the once thriving communities which were formerly scattered throughout the region. Historical, social and aesthetic significance. Local significance.

Photograph/Plan



Name:

Flowerdale School


Flowerdale Road

Address: Town/Place

Flowerdale

Reference No: TGA 02

Suburb/Locality The Gap



Flowerdale School, east elevation. The name can just be made out up high on the gable.

Name:

The Gap hall site and tennis courts

Reference No:

TGA 03

Address:

Downside Road and Gap Hall Road

Town/Place

The Gap

Suburb/Locality The Gap

Other Names

Current Heritage Listings

Related Places

Thematic Context

Cultural site/Sport

Site Type

Hall/tennis

Property Details

Map Reference

Coolamon 8328-S 248 283

Historical Background

Description

There were originally three tennis courts, a hall and an oval on this site. The hall was demolished at least 30 years ago. The site is now used for grazing purposes.

Statement of Significance

The site is of historical and social significance as a former focus for community leisure and sport activities. Local significance.

Photograph/Plan



Name:

The Gap hall site and tennis courts

Reference No:

TGA 03

Address:

Downside Road and Gap Hall Road

Town/Place The Gap

Suburb/Locality The Gap



Former tennis courts, hall site and recreation ground, The Gap.

Name:

Umbango Siding

Reference No:

TAR 41


Address:

Town/Place

Nugents Road

Umbango

Suburb/Locality Tarcutta



Umbango siding, remains of gate



The railway line embankment snakes away from the Umbango Siding.

Name:

Tooyal recreation ground

Reference No: T

TGA 04

Address:

The Gap Road

Town/Place

The Gap

Suburb/Locality The Gap

Other Names

Current Heritage Listings

Related Places

Thematic Context

Sport

Site Type

Recreation ground

Property Details

Map Reference

Coolamon 8328-S 235 275

Historical Background

Description

The Tooyal recreation ground is no longer in use. There remains a concrete cricket pitch and a ruinous hall building.

Statement of Significance

The site is of historical and social significance as a former focus for community leisure and sport activities. Local significance.

Photograph/Plan



Sources of Information

Prepared by Peter Freeman Pty Ltd, Conservation Architects & Planners, Canberra, in association with Ms Sherry Morris, Historian, Wagga Wagga.

Name:

Kittegora school site

Reference No:

TGA 05

Address:

Kittegora School Road

Town/Place

Tooyal

Suburb/Locality The Gap

Other Names

Current Heritage Listings

Related Places

Thematic Context

Education

Site Type

School

Property Details

Map Reference

Coolamon 8328-S 148 355

Historical Background


Description

This site comprises perimeter plantings of kurrajongs and a row of [Photinia robusta] exotic species to the north elevation, the remains of two small rock gardens, brick scatters, the remains of a tennis court and the remains of a post and wire fence.

Statement of Significance

This former schools such is a poignant reminder of the once thriving communities which were formerly scattered throughout the region. Historical and social significance. Local significance.

Photograph/Plan



Name:

Concrete ruin

Reference No:

TGA 06

Address:

The Gap Road

Town/Place

Tooyal

Suburb/Locality The Gap

Other Names

Current Heritage Listings

Related Places

Thematic Context

Site Type

Property Details

Map Reference

Coolamon 8328-S 161 281

Historical Background

Description

Substantial ruin. Walls are concrete scored to resemble ashlar below window height and to the rear elevation and with pebble render above. Hip roof is clad with cgi. Stumps are pine tree logs, floor is timber and ceilings are moulded plaster sheet. There are concrete moulded skirting. The residence features a large ballroom. It has been extensively vandalised and termites are present. At the roadside nearby there is a very large Moreton Bay fig tree.

Statement of Significance

Historical and aesthetic significance and something of a local landmark. Local significance.

Photograph/Plan



Name:

Moreton Bay fig

Reference No: 7

TGA 07

Address:

The Gap Road

Town/Place

Tooyal

Suburb/Locality The Gap

Other Names

Current Heritage Listings

Related Places

Thematic Context

Site Type

Property Details

Map Reference

Coolamon 8328-S 161 281

Historical Background

Description

A very large specimen of a Moreton Bay fig, presumed to be associated with the nearby ruin.

Statement of Significance

Significant as a particularly fine specimen of Moreton Bay fig tree in the Wagga Wagga region. Local significance.

Photograph/Plan



Name:

Bonna Vista

Reference No:

TRO 01

Address:

Burkes Creek Road

Town/Place

The Rock

Suburb/Locality The Rock

Other Names

Current Heritage Listings

Related Places

Thematic Context

Pastoralism

Site Type

House

Property Details

Map Reference

The Rock 8327-3-N 160 957

Historical Background

Said to be the original Kohlhagen homestead.

Description


Situated on the north bank of Burke's Creek, a pise residence with an encircling bullnose verandah. The roof is clad with corrugated iron. There are 4-pane windows, but marks on the wall evidence French doors. A breezeway between the rear kitchen building and the front house has been enclosed.

Statement of Significance

Historical and aesthetic significance as a relatively intact and comparatively untouched settlers residence. Local significance.

Photograph/Plan

Sources of Information Jenny Garnsey, Bonna Vista



Name:

Briscoe grave site

Reference No:

TRO 02

Address:

Collingullie Road

Town/Place

The Rock

Suburb/Locality The Rock

Other Names

Current Heritage Listings

Related Places

Thematic Context

Death

Site Type

Burial site

Property Details

Map Reference

The Rock 8327-3-N 106 975

Historical Background

This burial site is possibly just out of the study area.


Description

Situated on the western roadside of the Collingullie Road, on the north bank of Burkes Creek. The marble plaque is inscribed 'Sacred to the Memory of Arthur, youngest son of E. & H.H. Briscoe. Born Sept 10 1892. Died Oct 2nd 1893. Tho' lost to sight to memory dear.' There is a small granite headstone with marble plaque fixed to its east face. Surrounded by white painted cast iron fence with stone supports.

Statement of Significance

This child's grave is a poignant reminder of the hardships of life in the country during the 19th century. Aesthetic significance. Local significance.

Photograph/Plan



Sources of Information Ross Scott

Prepared by Peter Freeman Pty Ltd, Conservation Architects & Planners, Canberra, in association with Ms Sherry Morris, Historian, Wagga Wagga.

Name:

Railway Gate

Reference No:

TRO 03

Address:

Old Trunk Road

Town/Place

The Rock

Suburb/Locality The Rock

Other Names

Current Heritage Listings

Related Places

Thematic Context

Site Type

Property Details

Map Reference

The Rock 8327-3-N 139 988

Historical Background

In 1880 the railway connection between Bomen and Albury was opened, over a recognised distance of 10 miles [16 kilometres] between the settlements. The gate is situated fronting the Old Trunk Road at 90° to the nearby Main Southern Railway line.


Description

Timber framed gate with three metal bars, reinforcing metal cross-bar, brackets and latch. Mature fruit trees are on the site.

Statement of Significance

An interesting remnant of an earlier railway era. Local significance.

Photograph/Plan



Sources of Information

Uranquinty Public School Centenary History of Wagga Wagga, Keith Swan

Name:

The Old Trunk Road

Reference No:

TRO 04

Address:

Olympic Way [off]

Town/Place

The Rock

Suburb/Locality The Rock

Other Names

Current Heritage Listings

Related Places

Thematic Context

Transport

Site Type

Road

Property Details

Map Reference

The Rock 8327-3-N 135 985

Historical Background

The new surveyed road from Wagga Wagga to 'Hanging' Rock in 1880 met Burkes Creek on either side, vehicles crossing wherever the drivers thought they could cross without getting bogged.

Description

Unable to access this site, which is located to the west of the present Burkes Creek bridge crossing, however appears to be closed off and redirected part of Old Trunk Road/water course. The road adjoins the late 20th century property 'Rossmore', and is marked on the map as a closed road.

Statement of Significance

This evidence of the old trunk road between Wagga Wagga and The Rock is of historical significance as a remnant of an earlier, more challenging network of transport routes, prior to the construction of proper roads and bridges. Local significance.

Photograph/Plan



Sources of Information

William A. Bayley, Land Galore, Lockhart Shire Council, 1979 Ross Scott

Name:

School site

Reference No:

URA 01

Address:

Uranquinty-Cross Road

Town/Place

Mundowy

Suburb/Locality Uranquinty

Other Names

Current Heritage Listings

Related Places

Thematic Context

Education

Site Type

School

Property Details

Map Reference

Uranquinty 8327-4-S 123 098

Historical Background

Former location of the South Collingullie Public School and a tennis court. Both removed at least 40 years ago.

Description

Several brick particles scattered around the site. The perimeter is planted with mature peppercorn trees.

Statement of Significance

Historical and social significance to the local community. Local significance.

Photograph/Plan



Sources of Information

Kel Jenkins Kath McGeaghie

Name:

Kildare cottage

Reference No: URA 02

Address:

Old Station Road

Town/Place

Pearson

Suburb/Locality Uranquinty

Other Names

Current Heritage Listings

Related Places

Thematic Context

Pastoralism

Site Type

Ruin

Property Details

Map Reference

The Rock 8327-3-N 209 989

Historical Background

Original dwelling of Thomas Lothian Rodham who arrived in the Wagga Wagga district in 1899 and shortly after built this two room cottage. A verandah surrounded it and it is said that to keep his children occupied on a Sunday he planted an extensive orchard around the house. Still in Rodham ownership.

Description

A simple pise cottage with a corrugated iron gable roof.

Statement of Significance

Historical and social significance as a remnant of a simple early cottage. Local significance.

Photograph/Plan



Sources of Information Judy Rodham

Prepared by Peter Freeman Pty Ltd, Conservation Architects & Planners, Canberra, in association with Ms Sherry Morris, Historian, Wagga Wagga.

Name:

Old Calmsley

Reference No:

URA 03

Address:

Old Station Road [off]

Town/Place

Pearson

Suburb/Locality Uranquinty

Other Names

Current Heritage Listings

Related Places

Thematic Context

Pastoralism

Site Type

House

Property Details

Map Reference

The Rock 8327-3-N 205 987

Historical Background

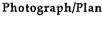
Built by Eric Sebels. Bought by Mr Dengate senior from Jim Milne 1920s. Was empty for a number of years before the present owner took it over. Supposed to include former Temora Railway Station refreshment counter.

Description

Substantial Federation era pise residence with a corrugated iron hip roof and a gable ended front projection featuring decorative half timbering. Timber post supported return verandah; windows have window hoods. Recently painted yellow.

Statement of Significance

Historical and aesthetic significance as a fine Federation era residence. Local significance.





Sources of Information
Sister Frances [nee Dengate]

Name:

Old Calmsley

Reference No:

URA 03

Address:

Old Station Road [off]

Town/Place

Pearson

Suburb/Locality Uranquinty



Old Calmsley

Name:

Wyadra Grave Site

Reference No:

URA 04

Address:

South Boundary Road

Town/Place

Pearson

Suburb/Locality Uranquinty

Other Names

Current Heritage Listings

Related Places

Thematic Context

Site Type

Property Details

Map Reference

Uranquinty 8327-4-S 151 064

Historical Background

The grave is probably that of children of the original selection on the hillside, as its marble plaque bears the inscription 'Sacred to the memory of the infant boys of E.W.C. & U.B. Bennett, who died 3rd Oct 1897 & 17 April 1898'.

Description

Small brick and concrete grave, with an inset marble plaque. Located in a paddock and open to stock.

Statement of Significance

Historical significance and an evocative reminder of the hardships of rural life during the 19th century. Local significance.

Photograph/Plan



Sources of Information Mrs. I Klimpsch

Name:

Water tower

Reference No:

URA 05

Address:

Best Street, cnr Uranquintry Street

Town/Place

Uranquinty

Suburb/Locality Uranquinty

Other Names

Current Heritage Listings

Related Places

Thematic Context

Utilities

Site Type

Water

Property Details

Map Reference

Uranquinty 8327-4-S 226 057

Historical Background

Description

Large concrete water tank atop a reinforced concrete stand.

Statement of Significance

Aesthetic significance as a town landmark.

Photograph/Plan

Sources of Information

Name:

Uranquinty Cemetery

Reference No:

URA 06

Address:

Churches Plain Road [off]

Town/Place

Uranquinty

Suburb/Locality Uranquinty

Other Names

Current Heritage Listings

Related Places

Thematic Context

Death

Site Type

Cemetery

Property Details

Map Reference

Historical Background

Description

Large, fairly isolated plot with representations of families from the late 19th and twentieth centuries interred there. Divided into denominations and well maintained. On the northern outskirts of the town.

Statement of Significance

Historical and social significance to the community of Uranquinty and district. Local significance.

Photograph/Plan



Sources of Information

Name:

Cenotaph

Reference No:

URA 07

Address:

Connorton Street

Town/Place

Uranguinty

Suburb/Locality Uranquinty

Other Names

Current Heritage Listings

Related Places

Thematic Context

Events

Site Type

Memorial

Property Details

Map Reference

Historical Background

A large number of young men from the district, both married and single, enlisted for World War I. At the end of the war the men were welcomed home at a public function in the hall and each man presented with a gold watch. Later the cenotaph was erected in remembrance. Mrs W. Fry Stone officially unveiled the memorial. Trees were planted in Pearson Street, one for each soldier who enlisted. Fourteen men were killed in World War I and 2 in World War II.


Description

Stone obelisk with black marble plaque. Located on the perimeter of the village.

Statement of Significance

Social significance to the community of Uranquinty and district.

Photograph/Plan



Sources of Information

Name:

Liquid Explosives Store and Explosives Store

Reference No: UR

URA 08

Address:

Hanging Rock Road

Town/Place

Uranquinty

Suburb/Locality Uranquinty

Other Names

RAAF School [former] then Migrant Centre

Current Heritage Listings

Related Places

Thematic Context

Migration/Defence

Site Type

Migrant camp/Flying school

Property Details

Map Reference

Uranguinty 8327-4-S 186 045

Historical Background

Built on what is now L & J Lewington's property 'Churchill Square', made famous by the production of prize-winning wheat crops. The RAAF School at Uranquinty commenced construction in September 1941. Pilots were trained in Wirraway aircraft. Most pilots were transferred to Point Cook in 1947 and from 1948 until 1952 it was used as a Migrant Camp as part of Australia's post-war immigration scheme. From 1952 until 1958 pilots were trained here for the Korean War. The base was closed down in 1958 and operations were transferred to Point Cook. Mr L. Lewington purchased the property at auction in 1964.

Description

The Liquid Explosives Store [pictured below] is a brick building with gable ended walls [forming parapets] at either end and a corrugated iron roof. There are bands of horizontal windows with frosted glass. The Explosives Store [pictured over] is of brick and timber with a hip roof supported on timber brackets. Otherwise the site is mass of piles of debris and concrete slabs. The hangar shelters farm machinery.


Statement of Significance

Historical and social significance as a remnant of the RAAF School 1941-1947 and 1952-1958] and Migrant Camp [1948-1952] which were located here. Both the Flying School and Migrant Camp operated independently to the town but stimulated the community financially and socially. State significance.

Photograph/Plan

Sources of Information

Jenny Lewington Uranquinty Public School Centenary, 1880-1980



Name:

Liquid Explosives Store and Explosives Store

Reference No: URA 08

Address:

Hanging Rock Road

Town/Place

Uranquinty

Suburb/Locality Uranquinty

Former RAAF Flying School Explosives Store.



Name:

Uranquinty Reserve

Reference No:

URA 09

Address:

Hanging Rock Road

Town/Place

Uranquinty

Suburb/Locality Uranquinty

Other Names

Current Heritage Listings

Related Places

Thematic Context

Site Type

Property Details

Map Reference

Uranquinty 8327-4-S 208 065

Historical Background

This was the original Uranquinty Public School site, prior to construction of the main Sydney-Melbourne railway. The original school was known as the Sandy Creek School and was situated on 2 acres of land approximately 2.5 km west of Uranquinty. The site, which was then part of the Pomingalarna run, was purchased by the Department of Education in 1878. A brick school and attached residence opened in 1880. The original doorstep is now located at the present Uranquinty Public School. The dirt track the site fronts was the main road that went north through Kapooka to Wagga Wagga and south to The Rock. Nominated Crown Reserve.

Description

A secluded site with a collection of old building debris littering the site. There is a large concrete well and a corrugated iron and timber pavilion shelter.

Statement of Significance

Historical significance to the Uranquinty and district community. Local significance.

Photograph/Plan



Sources of Information

Name:

St Patrick's Roman Catholic Church

Reference No: URA 10

Address:

Morgan Street

Town/Place

Uranquinty

Suburb/Locality Uranquinty

Other Names

Current Heritage Listings

Related Places

Thematic Context

Religion

Site Type

Church

Property Details

Map Reference

Uranquinty 8327-4-S 223 053

Historical Background

Built at the southern end of Morgan Street near the Bridge Street corner during the early 1920s. Mass celebrated on the second and fourth Sundays of the month with the Priest coming from St Michael's Cathedral in Wagga Wagga.


Description

A red brick church with a steeply pitched gable roof with exposed rafters. Features include buttresses and timber lancet windows. White painted render detailing to the buttresses and window heads. There has been a sympathetic extension to the rear corner.

Statement of Significance

Historical and social significance to the Roman Catholic community of Uranquinty and district. Local significance.

Photograph/Plan



Sources of Information

Name:

Uranquinty Hotel

Reference No: URA 11

Address:

Morgan Street

Town/Place

Uranquinty

Suburb/Locality Uranquinty

Other Names

Current Heritage Listings

Related Places

Thematic Context

Commerce

Site Type

Hotel

Property Details

Map Reference

Uranquinty 8327-4-S 226 055

Historical Background

Built in the 1880s by William and C. Jayne Hardiman. Extensions and renovation carried out over the years by its many owners.

Description

Long low building with a prominent central gable projection featuring decorative half timbering to the gabel end. The hip roof is clad with corrugated iron. There are a series of doors and windows along the front elevation and a front verandah to either side of the projection.

Statement of Significance

The hotel forms an important community focus and is an attractive element in the main street of Uranquinty. Local significance.

Photograph/Plan



Sources of Information

Name:

Uranquinty General Store [former]

Reference No: URA 12

Address:

Morgan Street, cnr Uranquintry Street

Town/Place

Uranquinty

Suburb/Locality Uranquinty

Other Names

Current Heritage Listings

Related Places

Post Boxes

Thematic Context

Commerce

Site Type

Store

Property Details

Map Reference

Uranquinty 8327-4-S 228 056

Historical Background

This was originally a bakery; the bakehouse still stands at the rear of the store. The last bread was baked here during the 1960s by Sam Castle. The Post Office operated within this formerly bustling General Store. It has closed this year and the business and post office is conducted in a combined store and petrol station next door.


Description

Brick construction with a corrugated iron roof and an awning verandah. There is a fixed timber bench on the footpath to the front of the building.

Statement of Significance

This former general store was until recent times the focus of the Uranquinty community and is of historical and social significance. Local significance

Photograph/Plan



Sources of Information

Name:

Uranquinty General Store [former] post boxes

Reference No: URA 13

Address:

Morgan Street, cnr Uranquintry Street

Town/Place

Uranguinty

Suburb/Locality Uranquinty

Other Names

Current Heritage Listings

Related Places

General Store [former]

Thematic Context

Site Type

Property Details

Map Reference

Uranquinty 8327-4-S 228 056

Historical Background

Private mail boxes, thirty in number. Postal facilities in the form of a receiving office opened here in 1880. The railway station was upgraded 1899 and served as an unofficial post office. The endeavours of the community to establish an official post office have been frustrated and the post office has moved as an adjunct to other businesses. It is presently incorporated in the new general store/petrol station.


Description

Filigree-fronted mail boxes. The top half is solid metal to accommodate a keyhole. The mailboxes are located on the front wall of the former general store, beneath the awning verandah.

Statement of Significance

This former general store and post office was until recent times the focus of the Uranquinty community. The post boxes are of historical and aesthetic significance. Local significance.

Photograph/Plan



Sources of Information

Name:

St Cuthbert's Church of England Church

Reference No: URA 14

Address:

O'Connor Street

Town/Place

Uranquinty

Suburb/Locality Uranquinty

Other Names

Current Heritage Listings

Related Places

Thematic Context

Religion

Site Type

Church

Property Details

Map Reference

Uranquinty 8327-4-S 227 054

Historical Background

This building replaced an earlier timber church built on land donated by Mr Rod Hoare of Wagga Wagga on the western side of the village in 1895. Other denominations used the church until their churches were built and the of church was used as a house for many years. The Spaul family donated the land for this church, on the eastern side of the village. Volunteers helped gather material and lay foundations. The foundation stone was laid by the Bishop of the Riverina Diocese on 26 June 1954. The church was consecrated on 3 November 1974.

Description

A simple brick church with a steeply pitched gable roof. There is a brick porch to the front elevation with a central entrance door. There is a low brick fence with decorative cast iron gate and a variety of trees and shrubs to the grounds, including a mature Lombardy poplar to the rear.

Statement of Significance

Social significance to the Anglican community of Uranquinty and district. Local significance.

Photograph/Plan



Sources of Information

Name:

Trinity Lutheran Church

Reference No:

URA 15

Address:

O'Connor Street

Town/Place

Uranquinty

Suburb/Locality Uranquinty

Other Names

Current Heritage Listings

Related Places

Thematic Context

Religion

Site Type

Church

Property Details

Map Reference

Uranquinty 8327-4-S 226 054

Historical Background

Built in 1922 by Mr Lonergan from Wagga Wagga. The land was donated by J. Kohlhagen and W. Kroker. Much of the woodwork including the altar was the work of Mr F. Siebels. Total cost of the building was £700. An electronic organ was installed in 1969 to replace the first American organ.

Description

Simple red brick country church with a steep pitched gable roof with exposed rafters. White painted render highlights the lancet windows and buttresses and encircles the building at window sill height.

Statement of Significance

Historical and social significance to the Lutheran community of Uranquinty and district. Local significance.

Photograph/Plan



Sources of Information

Name:

Weatherboard cottage

Reference No: UI

URA 16

Address:

O'Connor Street

Town/Place

Uranquinty

Suburb/Locality Uranquinty

Other Names

Current Heritage Listings

Related Places

Thematic Context

Townships

Site Type

House

Property Details

Map Reference

Uranquinty 8327-4-S 228 056

Historical Background


Description

Simple timber cottage with corrugated iron gable roof and a verandah across the front elevation.

Statement of Significance

This timber cottage appears to be substantially intact and is a remnant of early Uranquinty township development. Local significance.

Photograph/Plan



Sources of Information

Name:

Ganawarra

Reference No:

URA 17

Address:

Pearson Street

Town/Place

Uranquinty

Suburb/Locality Uranquinty

Other Names

Current Heritage Listings

Related Places

Thematic Context

Townships

Site Type

House

Property Details

Map Reference

Historical Background

James & Lou Taber were amongst the first to built homes at Uranquinty. They carried out contract work and farming, settling in 1892. This was the family home of Misses Florance [1893-1976] and Elizabeth [1897-1975] Taber. The sisters earn a most affectionate chapter in the UPSC booklet for their lifelong interest and involvement in Uranquinty.


Description

Red brick residence with a corrugated iron hip roof and encircling bullnose verandah with decorative timber brackets. Attractive fence and garden.

Statement of Significance

Historical, aesthetic and social significance to the town of Uranquinty, and an attractive element in the streetscape. Local significance.

Photograph/Plan



Sources of Information

Name:

Memorial Avenue

Reference No: U

URA 18

Address:

Pearson Street

Town/Place

Uranquinty

Suburb/Locality Uranquinty

Other Names

Current Heritage Listings

Related Places

Thematic Context

Site Type

Property Details

Map Reference

Uranquinty 8327-4-S

Historical Background

Avenue of White Cedars [Melia azederach] were planted in Pearson Street, to commemorate each soldier who went to war from Uranquinty.

Description

A row of White Cedars line the west side of Pearson Street- [northern block only].

Statement of Significance

This avenue of White Cedar trees has social significance as it was planted as a war memorial. Local significance.

Photograph/Plan



Sources of Information Uranquinty Public School Centenary, 1880-1980

Name:

Uranquinty Hall

Reference No:

URA 19

Address:

Pearson Street

Town/Place

Uranquinty

Suburb/Locality Uranquinty

Other Names

Current Heritage Listings

Related Places

Thematic Context

Cultural site

Site Type

Hall

Property Details

Map Reference

Uranquinty 8327-4-S 225 057

Historical Background

Hall completed 1910 with a loan of £1200. Built by John Gray and includes stage, dressing rooms, supper room. With constant use the debt was repaid within six months. The hall has been enlarged over the years and new windows have been inserted.

Description

Pressed metal hall with gable roof. Side walls are corrugated iron. Ripple iron to two metres, then pressed metal with a scale pattern. Interior original and very attractive with polished cypress pine stage and benches. Half timbering effect to front gable. Painted in brown and cream.

Statement of Significance

Historical, aesthetic and social significance and an important focus for the town as a centre of recreation activities. Unusual wall detailing and intact interior. State significance.

Photograph/Plan



Sources of Information

Name:

Uranquinty silos

Reference No:

URA 20

Address:

Pearson Street

Town/Place

Uranquinty

Suburb/Locality Uranquinty

Other Names

Current Heritage Listings

Related Places

Thematic Context

Agriculture

Site Type

Silos

Property Details

Map Reference

Uranquinty 8327-4-S 223 054

Historical Background

Built 1920 and received the first wheat delivery in 1920-21 season. Constructed by the Government as part of original scheme to establish grain elevator system in New South Wales. Uranquinty silo had capacity of 150 000 bushels [4050 tonnes]. Comprised workhouse, elevator and two concrete bins.

Description

Large concrete silos with corrugated elevator structure to top.

Statement of Significance

These concrete silos, were are commonly found dotted along railway lines, are the first structures associated with large-scale grain handling in the region and have a landmark quality. Local significance.

Photograph/Plan



Sources of Information

Name:

Uranquinty school

Reference No: URA 21

Address:

Uranquintry Street, cnr Pearson Street

Town/Place

Uranquinty

Suburb/Locality Uranquinty

Other Names

Current Heritage Listings

Related Places

Uranquinty Reserve

Thematic Context

Education

Site Type

School

Property Details

Map Reference

Uranquinty 8327-4-S 227 058

Historical Background

A new site for the school was reserved closer to the village and on the western side of the railway in 1899. A new brick school was built by Charles Hardy & Co for £419 and Williams and Bruce built a new residence for £685. These were ready for occupation in 1900.


Description

An attractive red brick Federation era school building with a hip roof featuring half timbering tot he gablets. A previously encircling verandah has been partly enclosed with weatherboard. The brick chimney is well detailed and there are air vents to the roof. A most attractive school.

Statement of Significance

Historical, aesthetic and social significance to the community of Uranquinty and district and a focus for the community. Local significance.

Photograph/Plan



Sources of Information

Name:

Wise grave

Reference No:

URA 22

Address:

Uranquinty-Cross Road

Town/Place

Uranquinty

Suburb/Locality Uranquinty

Other Names

Current Heritage Listings

Related Places

Thematic Context

Death

Site Type

Burial site

Property Details

Map Reference

Uranquinty 8327-4-5 173 076

Historical Background

Frederick Wise was an early settler in this area. When he died his family considered that Wagga Wagga was too far away for him to be buried there. The inscription on this headstone reads 'In Affectionate Remembrance/ Frederick Marryat Wise/ who departed this life May 13 1846'. Mrs Wise later remarried a Taylor and went to live in the village of Uranquinty.


Description

A white marble gravestone with a cyclone wire surround, situated in a paddock underneath a large eucalypt. The grave is appproximately 100 metres from the Uranquinty-Cross Road, at Roping Pole Swamp.

Statement of Significance

This early settler's burial site has a poignant quality and is of historical, aesthetic and social significance to the local community. Local significance.

Photograph/Plan



Sources of Information

Kath McGeaghie [great great granddaughter] Uranquinty Public School Centenary, 1980

Name:

Pomingalarna

Reference No: Y

YAR 01

Address:

Sturt Highway

Town/Place

South Wagga Wagga

Suburb/Locality Yarragundry

Other Names

Current Heritage Listings

Related Places

Thematic Context

Pastoralism

Site Type

House

Property Details

Map Reference

Wagga Wagga 8327-1-N 256 165

Historical Background

The first wheat crop in the district was grown on clear sandhill near Pomingalarna in 1846. It was sown by A. Marshall and B. Bennett with an old wooden plough, single furrow, drawn by four bullocks. The property was owned by the Wagga retail merchant David Copland from c1870s until the mid 20th century. Copland is believed to have built the existing house. Fire destroyed the earlier homestead in 1979.

Description

A substantial Federation era white painted brick residence with a corrugated iron gable roof. The main entrance faces north and features a gabled entrance portico with paired tapered columns resting on a face brick dwarf wall which extends around the encircling verandah. The verandah features decorative timber fretwork brackets. Chimneys are well detailed. Detailed brick pillars support entrance gates and there are mature plantings throughout the untended garden and a stone outbuilding similar to those at nearby Moorong.

Statement of Significance

Historical and aesthetic significance as a fine example of a substantial Federation era station residence. State significance.

Photograph/Plan



Sources of Information

Uranquinty Public School Centenary, 1880-1980 Daily Advertiser, 14 December 1979 and 10 April 1981

Name:

Yarragundry School [former]

Reference No:

YAR 02

Address:

Sturt Highway

Town/Place

Yarragundry

Suburb/Locality Yarragundry

Other Names

Current Heritage Listings

Related Places

Thematic Context

Education

Site Type

School

Property Details

Map Reference

Collingullie 8327-4-N 205 145

Historical Background

This was formerly the Yarragundry School.

Description

A brick former school, now in private ownership. A number of modifications have been undertaken.

Statement of Significance

Historical and social significance to the local community. Local significance.

Photograph/Plan

Sources of Information
John Petterson, Yarragundry Station



Name:

Cottage and pise outbuilding

Reference No: Y

YAR 03

Address:

Sturt Highway [RMB 1009]

Town/Place

Yarragundry

Suburb/Locality Yarragundry

Other Names

Current Heritage Listings

Related Places

Thematic Context

Pastoralism

Site Type

Farm complex

Property Details

Map Reference

Collingullie 8327-4-N 168 155

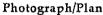
Historical Background

Description

A rendered brick or rendered pise cottage with a steeply pitched corrugated iron roof and an encircling bullnose verandah. To the rear there is a pise and timber outbuilding with a corrugated iron gable roof.

Statement of Significance

Historical and aesthetic significance as an intact example of early cottage and outbuilding complex. Local significance.



Sources of Information



Name:

Cottage and pise outbuilding

Reference No:

YAR 03

Address:

Sturt Highway [RMB 1009]

Town/Place

Yarragundry

Suburb/Locality Yarragundry

Pise and timber outbuilding.

